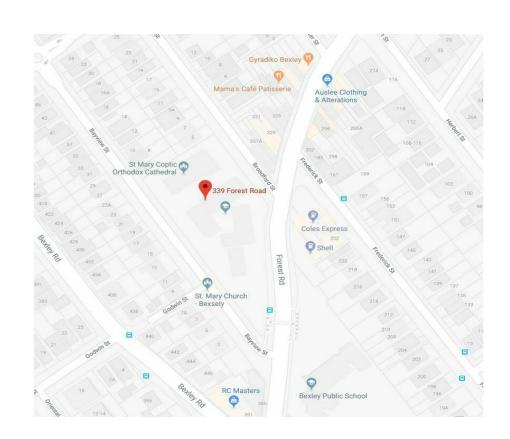
DEVELOPMENT SUMMARY

339 - 377 FOREST RD, BEXLEY NSW 2207 LOT 11; DP: 857 373 R2 Low Density Residential Zone Bayside Council

Site Area:	8388 sqm
Zone:	R2 - Low Density Residential
Max FSR:	0.5:1
Existing Buildings:	3175sqm
Proposed Childcare Building:	692 sqm
Total Area Combined:	3867 sqm (0.46:1)
Landscaped Area:	Existing = 1433.57 sqm (Approx) Proposed = 1437.5 sqm





Sheet List				
Number	Name	Current Revision	Current Revision Date	
00	Cover Sheet	Z	11/08/21	
)1	Context Plan	Z	11/08/21	
)2	Site Analysis Plan	Z	11/08/21	
)4	Basement Plan - Childcare	Z	11/08/21	
)5	Basement Driveway Ramp	Z	11/08/21	
)6	Ground Floor Plan - Childcare	Z	11/08/21	
)7	First Floor Plan - Childcare	Z	11/08/21	
)8	Roof Top Plan - Childcare	Z	11/08/21	
)9	Elevations	Z	11/08/21	
0	Elevations	Z	11/08/21	
1	Elevations	Z	11/08/21	
2	Sections	Z	11/08/21	
3	Basement Sections	Z	11/08/21	
3A	Height Comparison	Z	11/08/21	
4	Shadow Diagrams	Z	11/08/21	
5	Area Calculation Plans	Z	11/08/21	
5A	Existing Building Area Calcs	Z	11/08/21	
6	Construction Management Plan	Z	11/08/21	
7	Tree Management Plan	Z	11/08/21	
8	Waste Management Plan	Z	11/08/21	
9	Colours and Materials Schedule	Z	11/08/21	

	Sheet List		
Number	Name	Current Revision	Current Revision Date
	Context Elevations	Z	11/08/21
	Soil & Water Management Plan	Z	11/08/21
	3D Street Perspectives	Z	11/08/21
	3D Street Perspectives	Z	11/08/21
	3D Perspectives	Z	11/08/21
	Demolition Plan - Childcare	Z	11/08/21
	Fence Plan	Z	11/08/21
	Streetscape	Z	11/08/21
	Basement Parking Plan	Z	11/08/21
	Ground Level Parking Plan	Z	11/08/21
	Overflow parking for Feast Days	Z	11/08/21
	Ground Floor Solar Access	Z	11/08/21
	Level 1 Solar Access	Z	11/08/21
	Evacuation Plan - Basement	Z	11/08/21
	Evacuation Plan - Ground Floor	Z	11/08/21
	Evacuation Plan - Level 1	Z	11/08/21
	Evacuation Plan - Rooftop	Z	11/08/21
	Site Plan - Approved Works	Z	11/08/21
	Site Plan - Current	X	24/06/21
	Site Plan - Proposed	Z	11/08/21
	Playground Areas	Z	11/08/21





North >A Level 1, 95 Cronulla Street, Cronulla NSW 2230
>ABN 49 449 515 976 >T 02 9527 7459
>E architect@couvaras.com >W www.couvaras.com
Nominated Architect: Peter Couvaras Reg No.7344

Figured dimensions only to be used. Do not scale off draw Any discrepancies to be verified on site with architect.

			1740
Cover Sheet		Issue	Issue Z
339 Forest Rd, Bexley		Sheet	00
Scale @ A3	11/08/21		00



Figured dimensions only to be used. Do not scale off draw Any discrepancies to be verified on site with architect. >ARCHITECTS

Issued for LEC

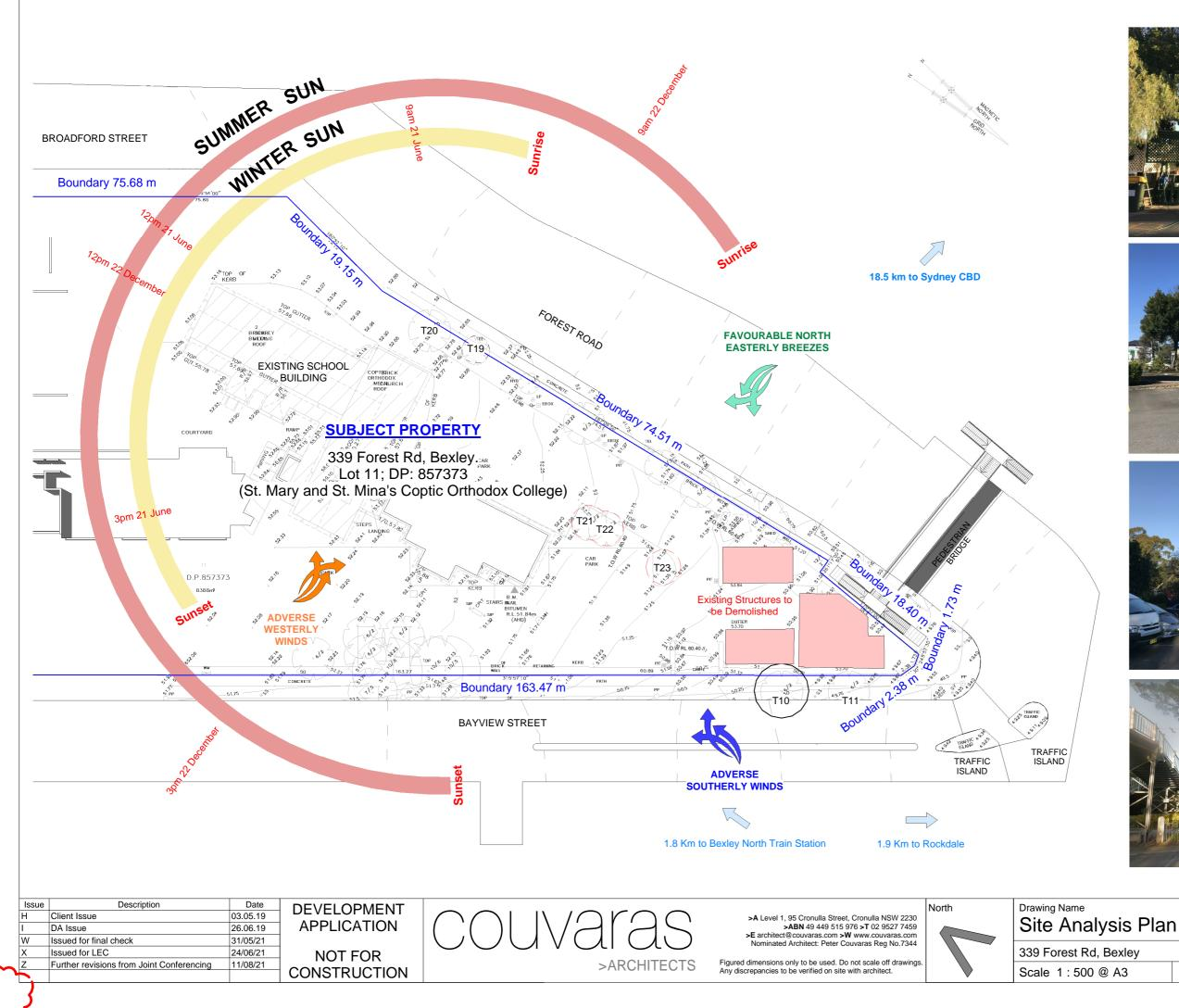
Further revisions from Joint Conferencing

24/06/21

11/08/21

CONSTRUCTION

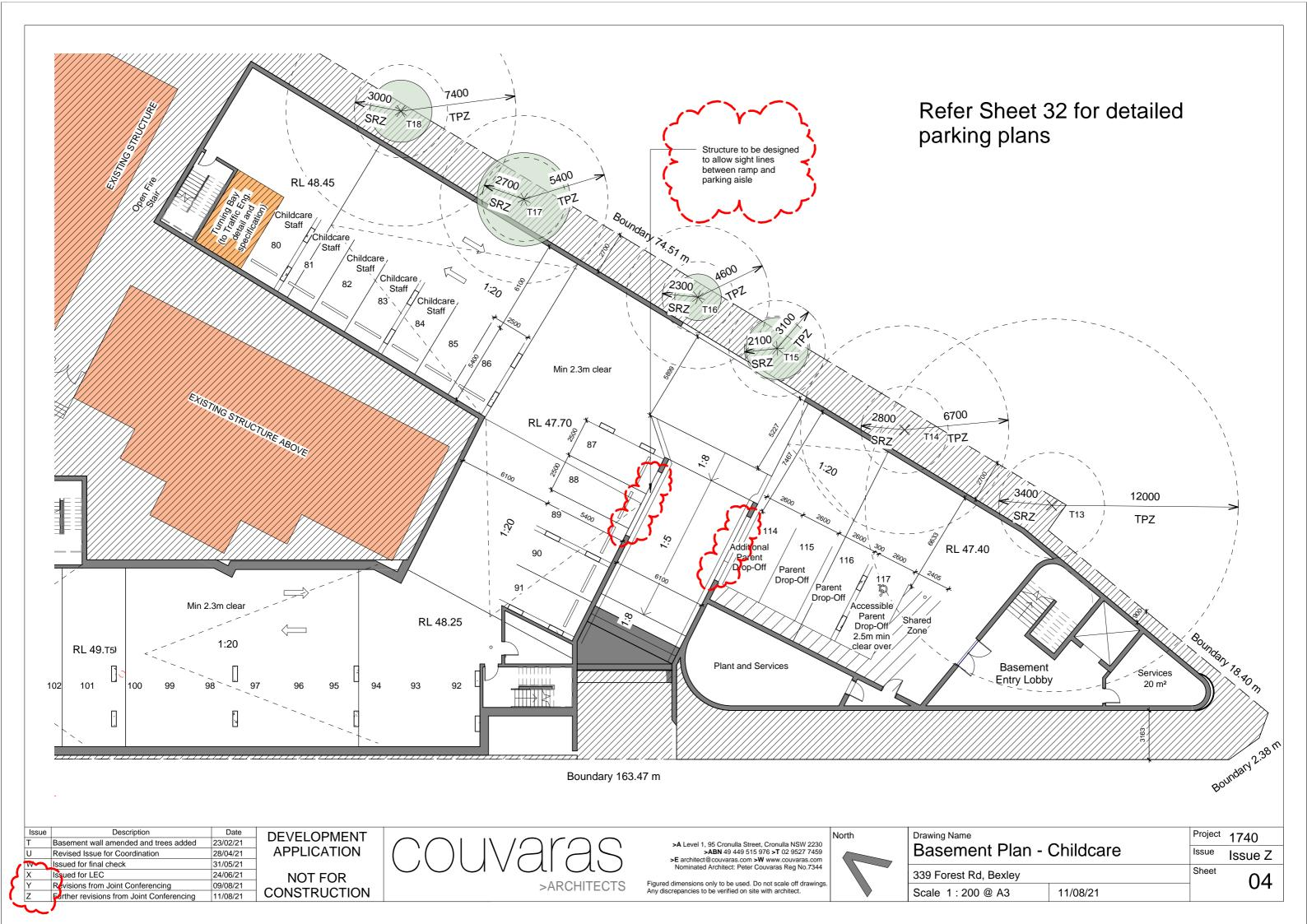
Drawing Name		Project	1740
Context Plan		Issue	Issue Z
339 Forest Rd, Bexley		Sheet	01
Scale 1:100 @ A3	11/08/21		

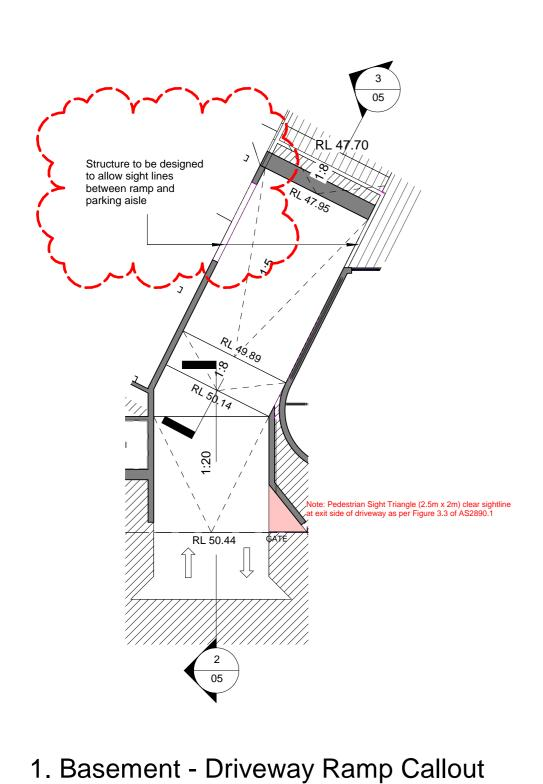




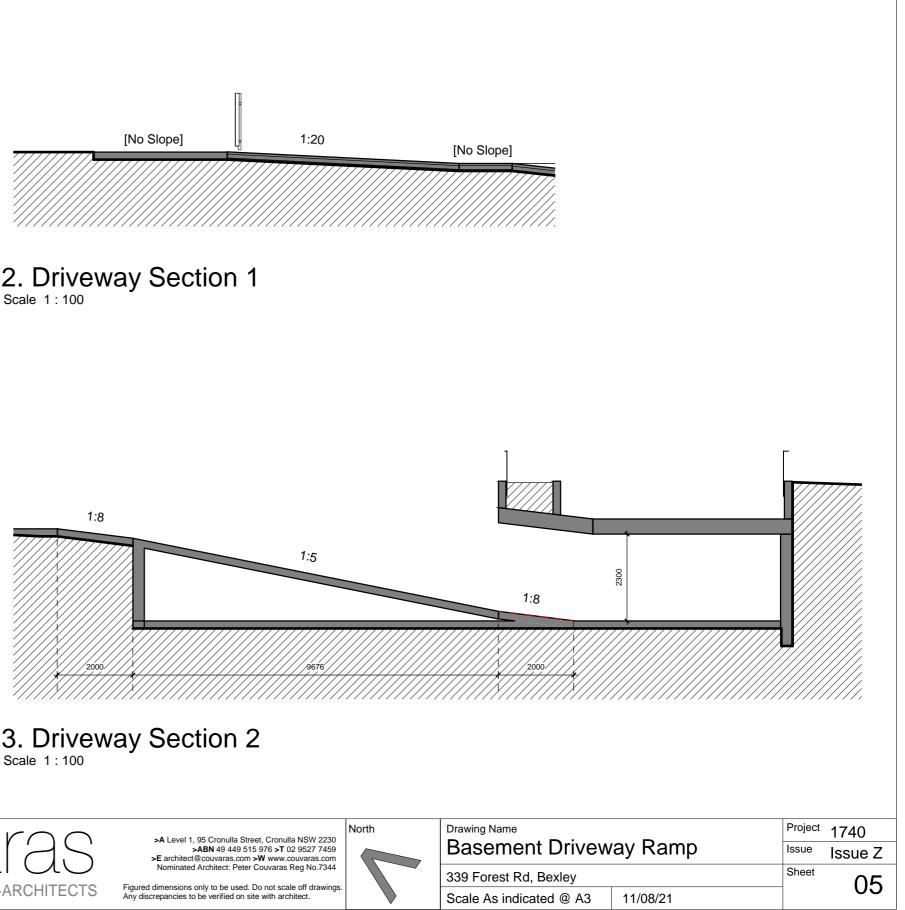
11/08/21

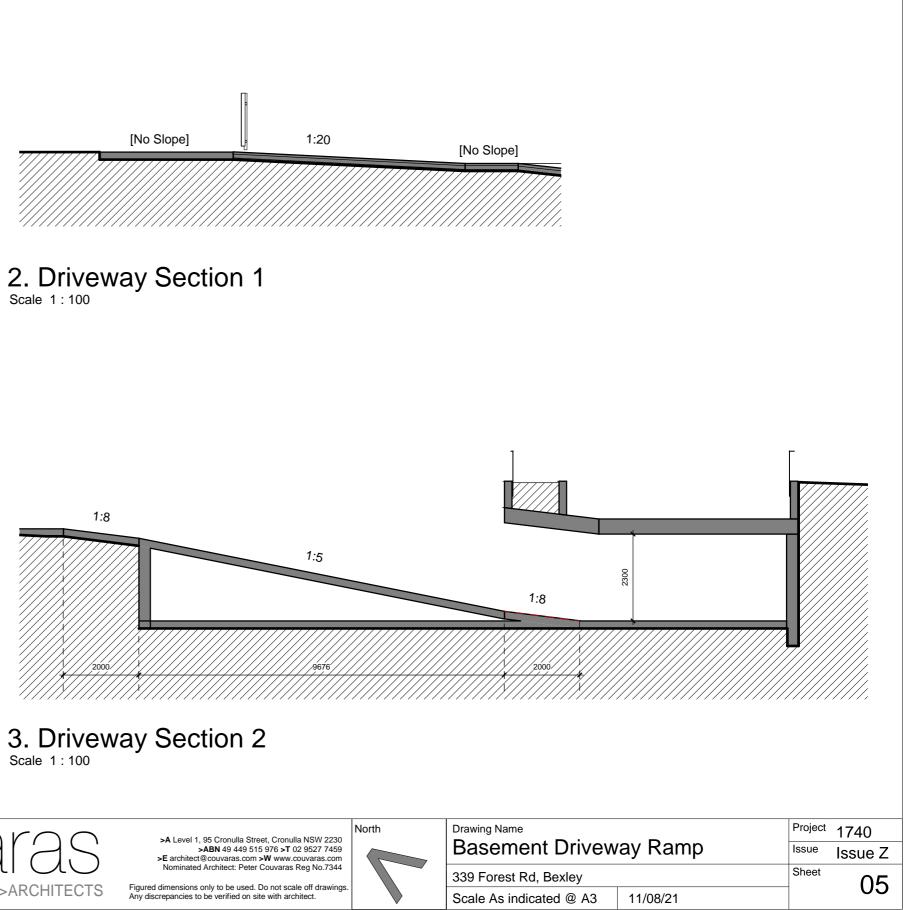
02



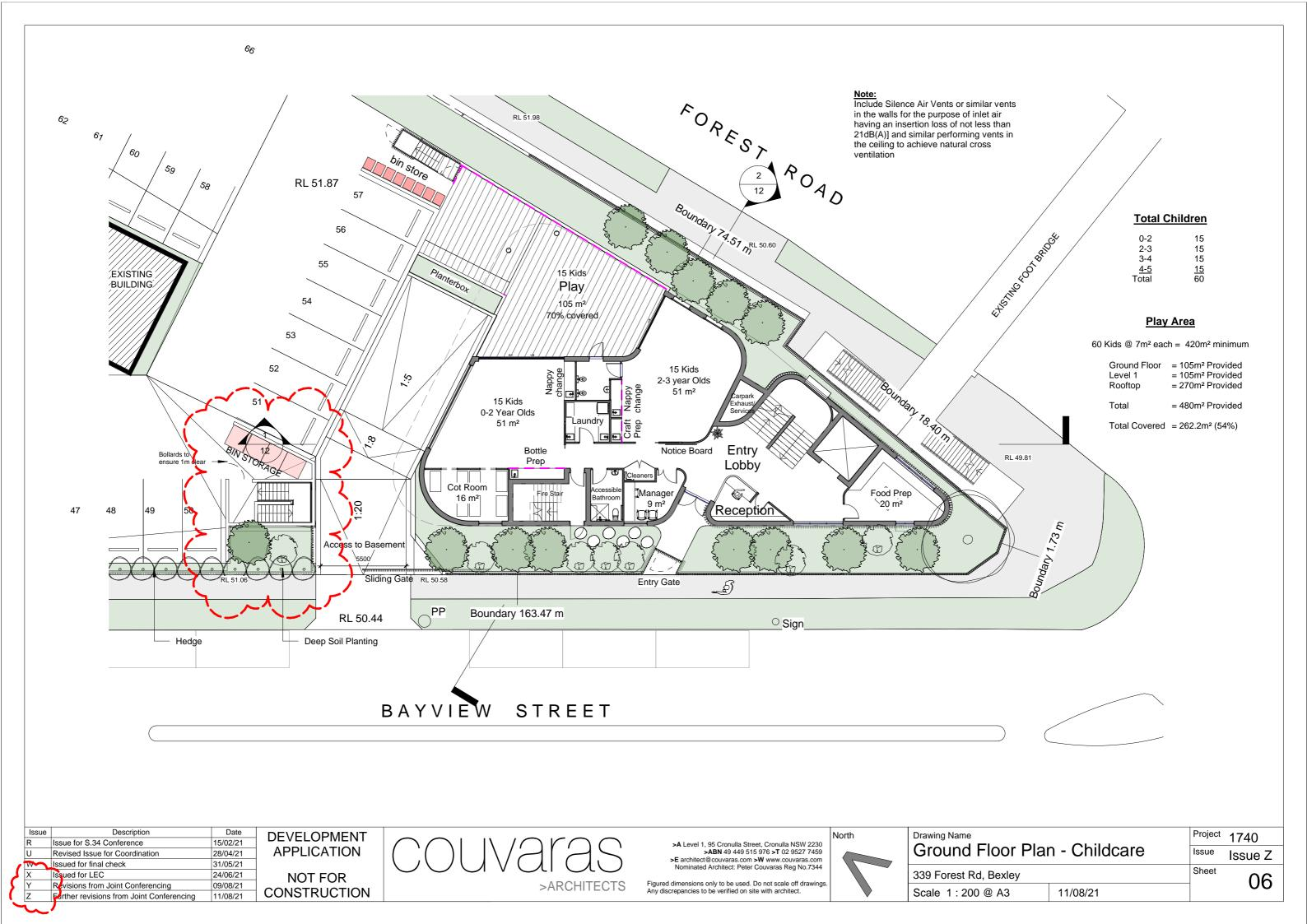


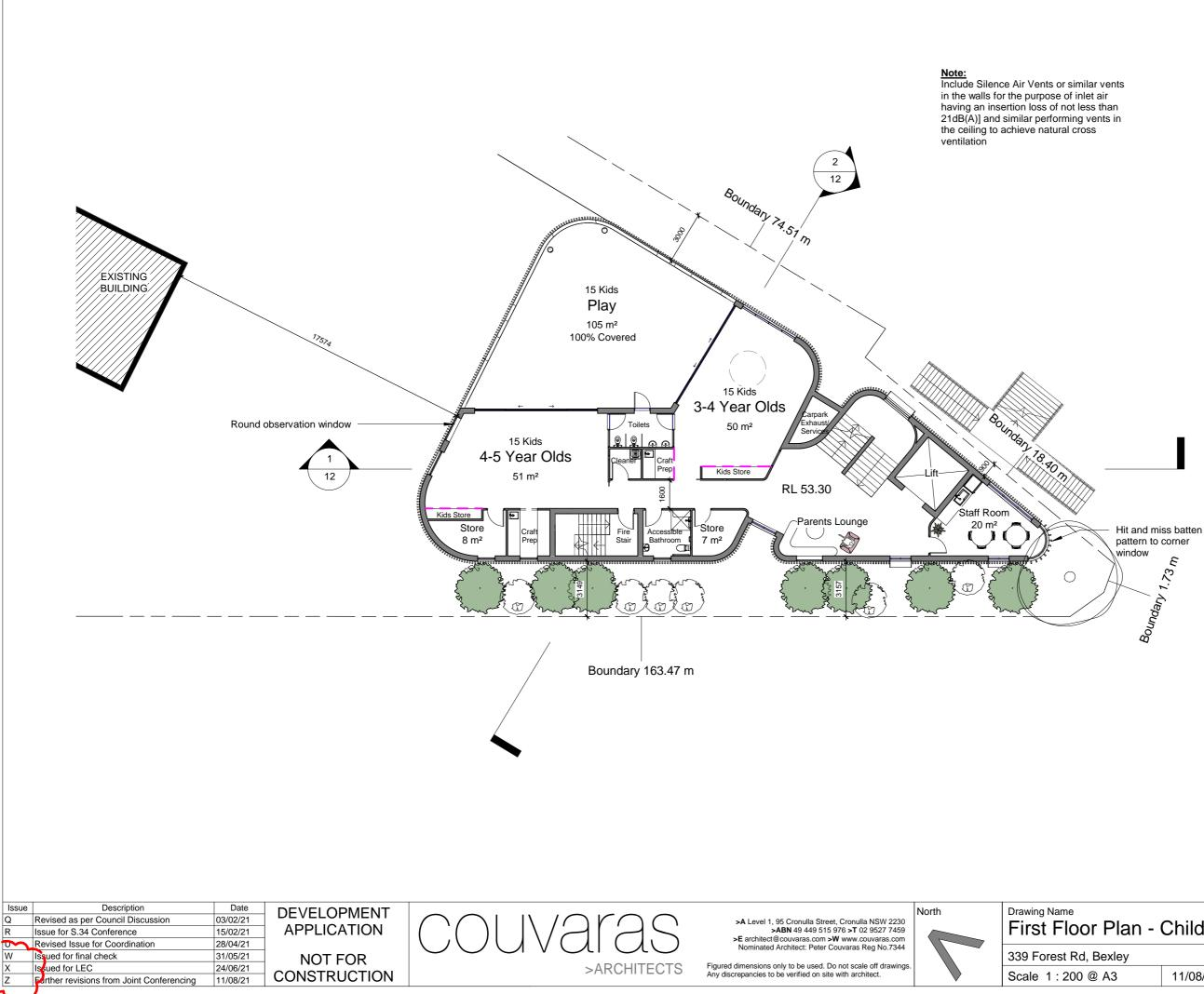
Scale 1:200



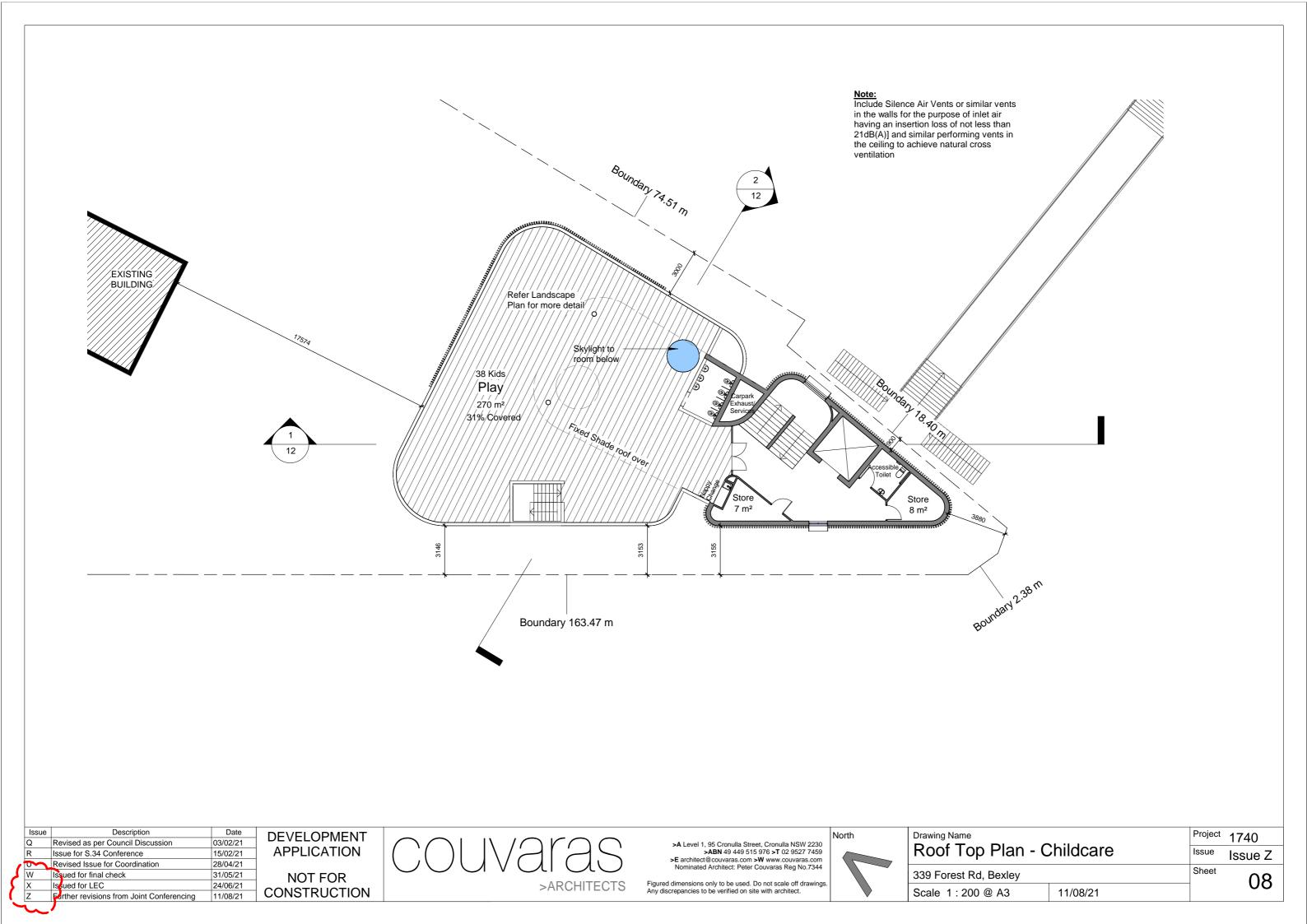


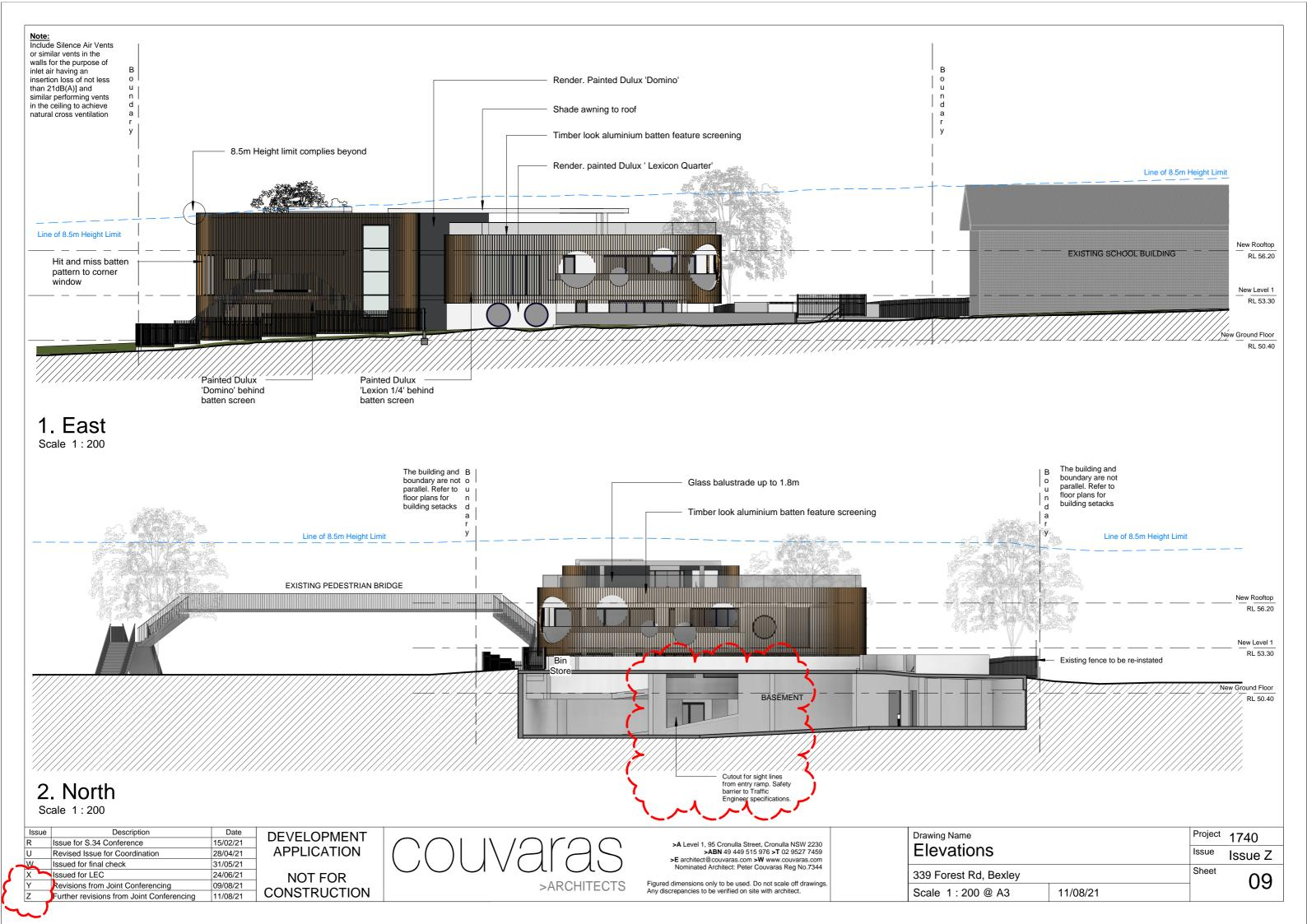


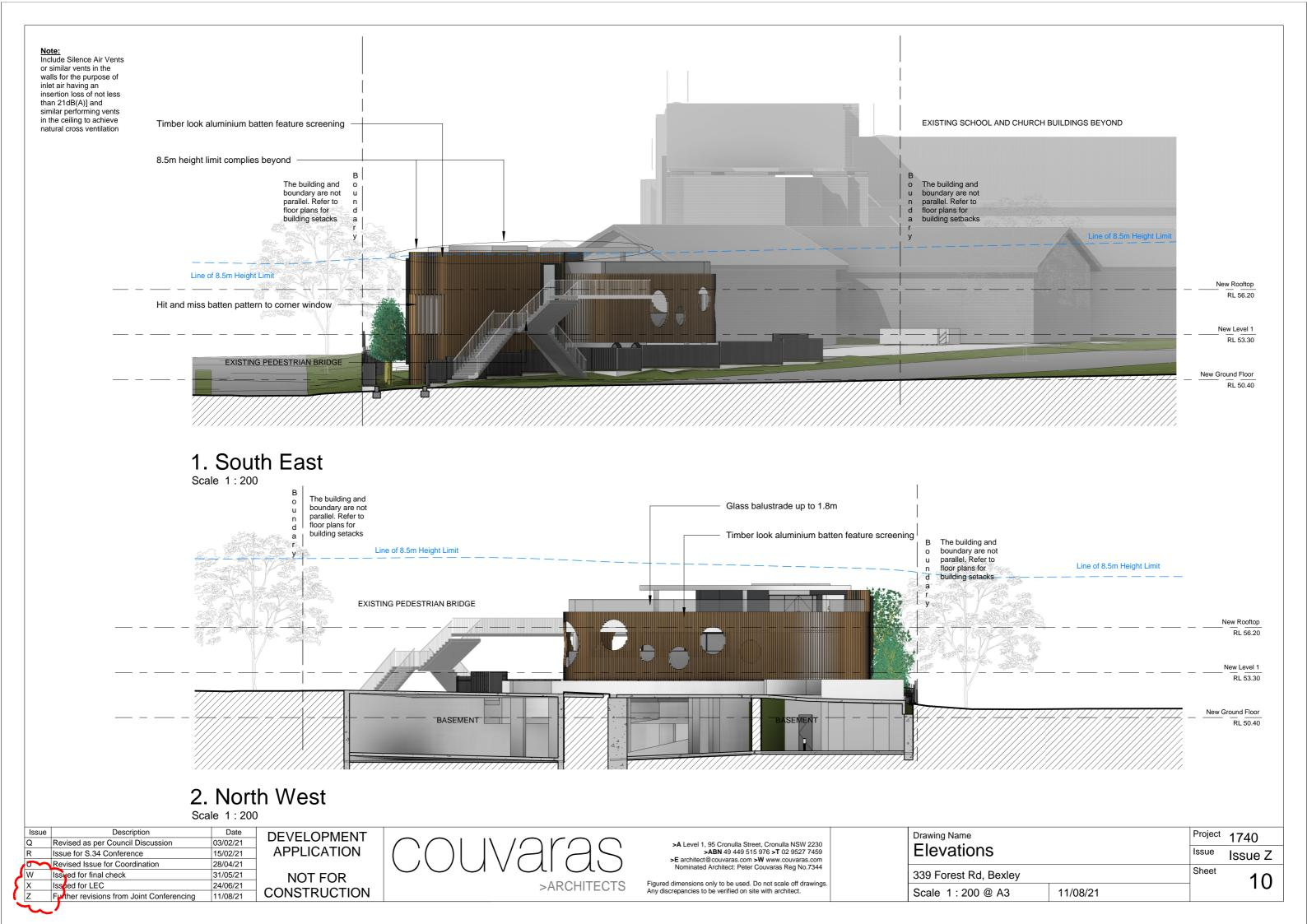


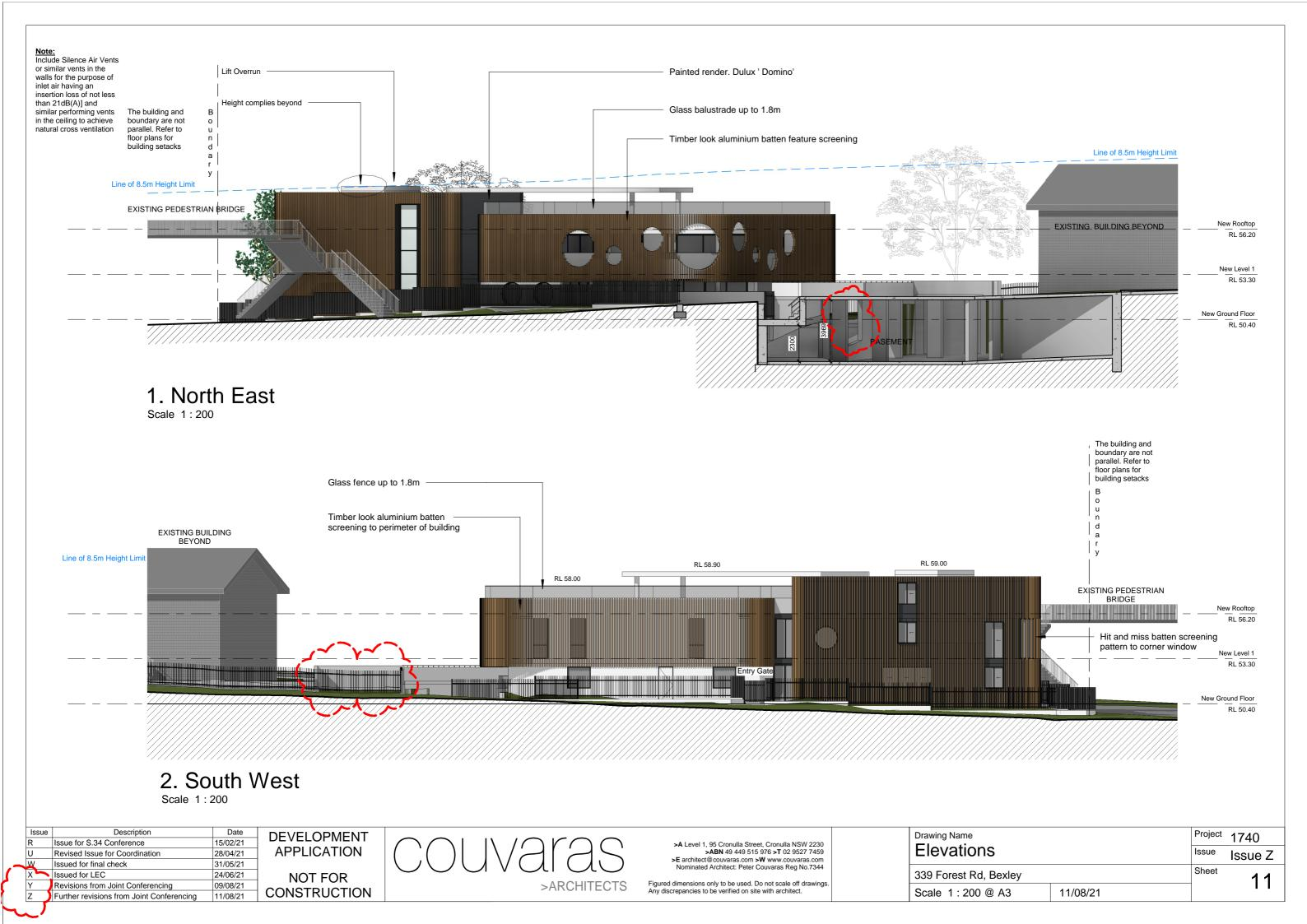


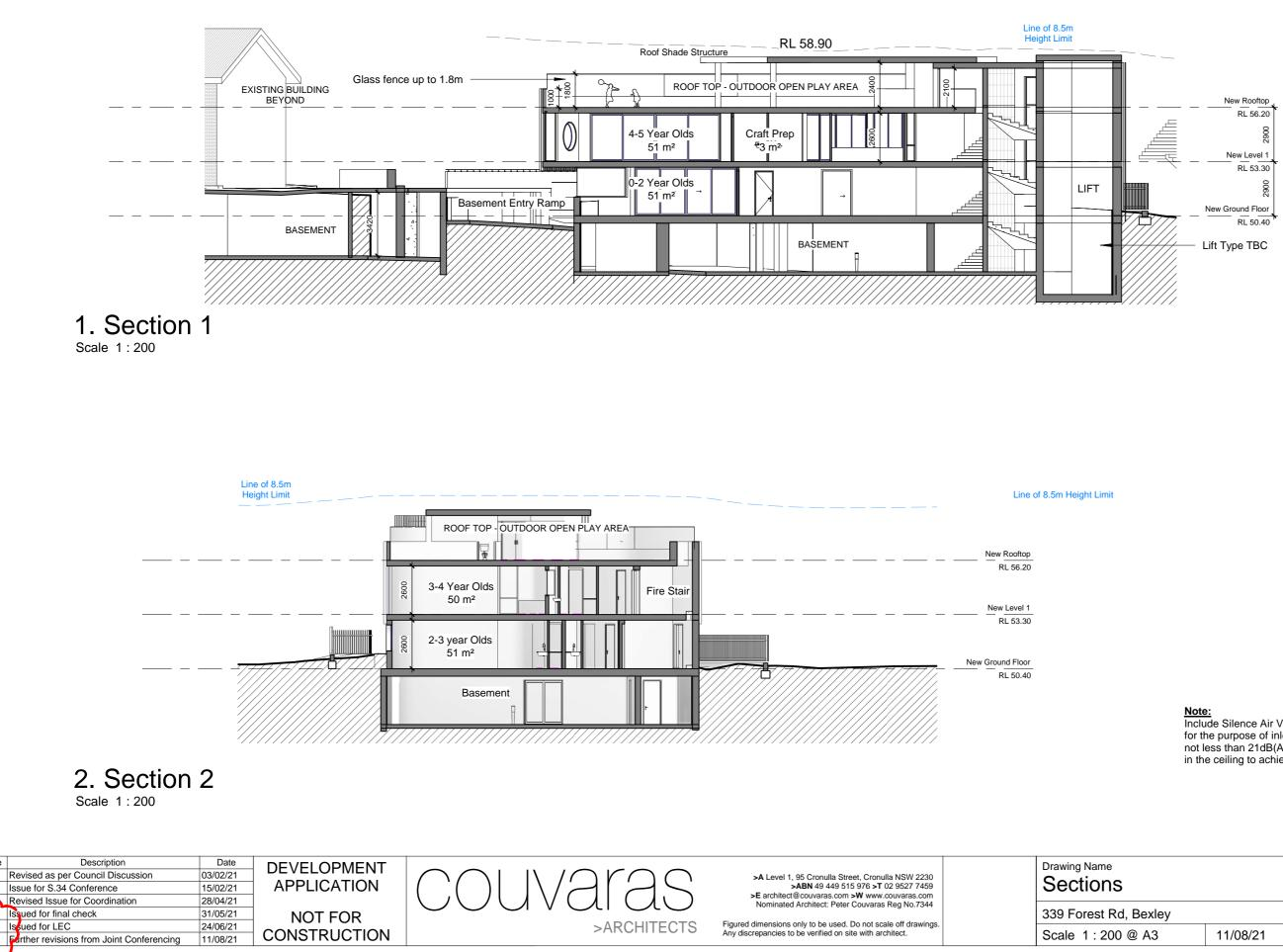
			1740
r Plan - Childcare		Issue	Issue Z
Bexley	Sheet	07	
@ A3	11/08/21		07











Issue

0

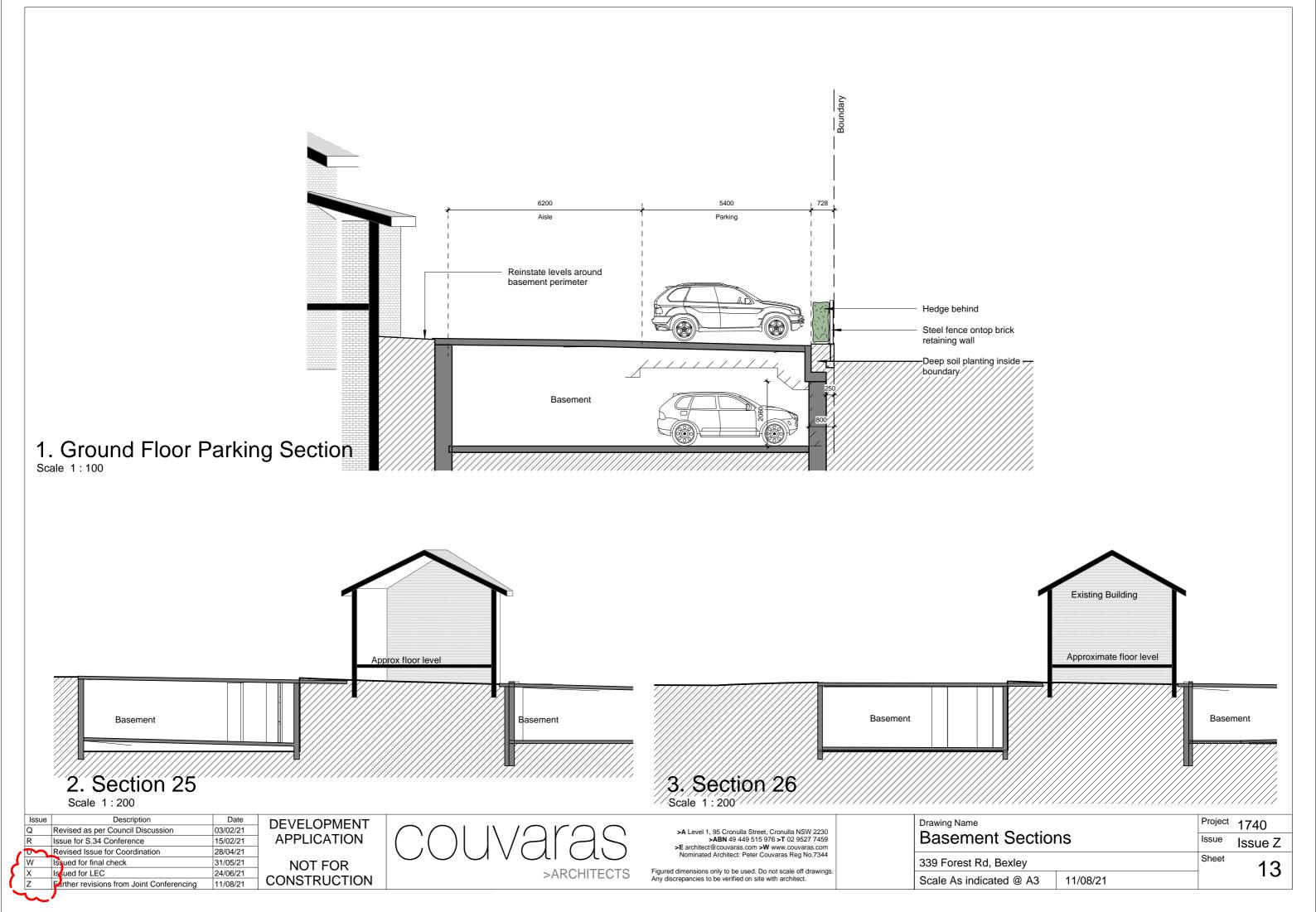
R

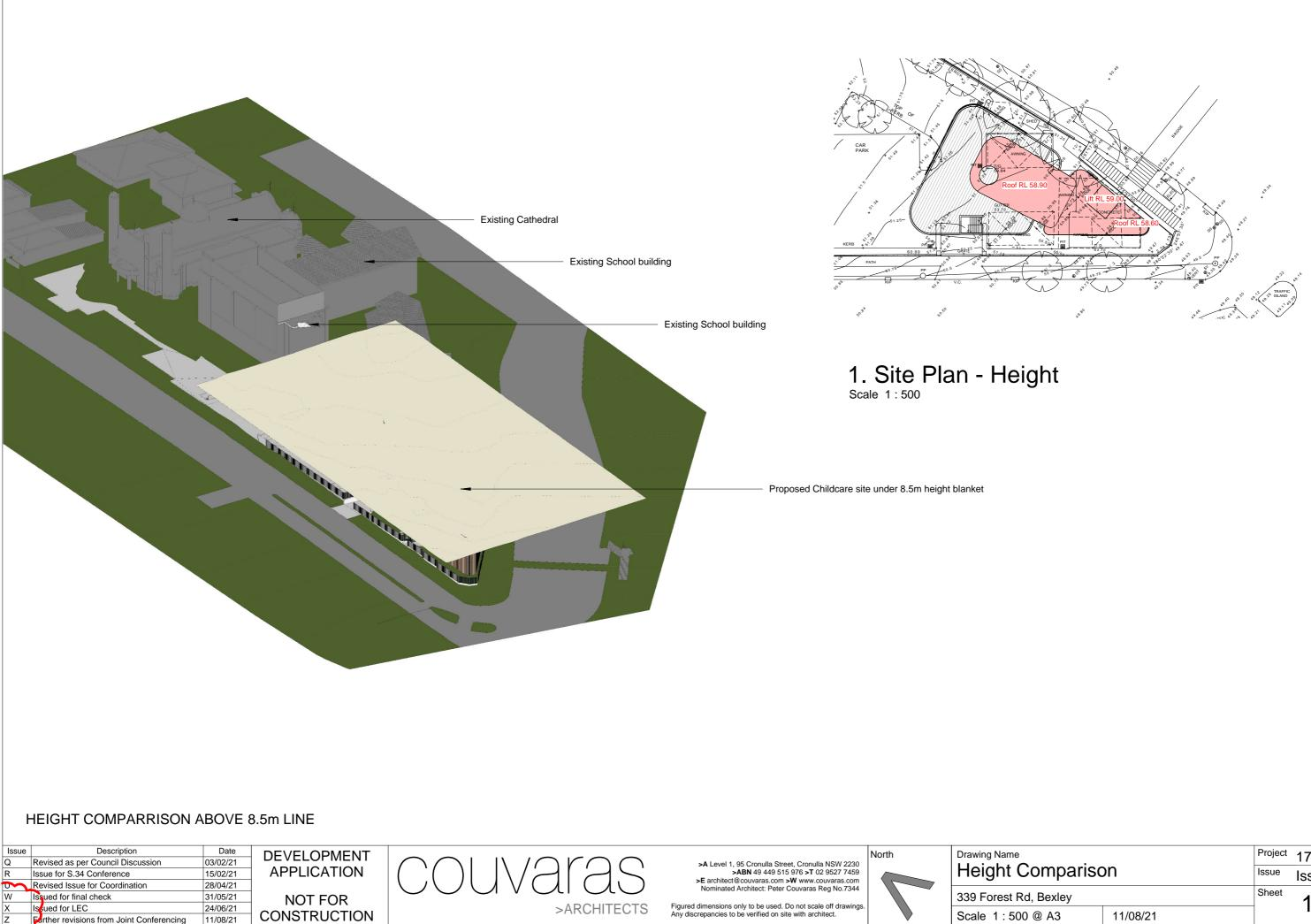
U

W

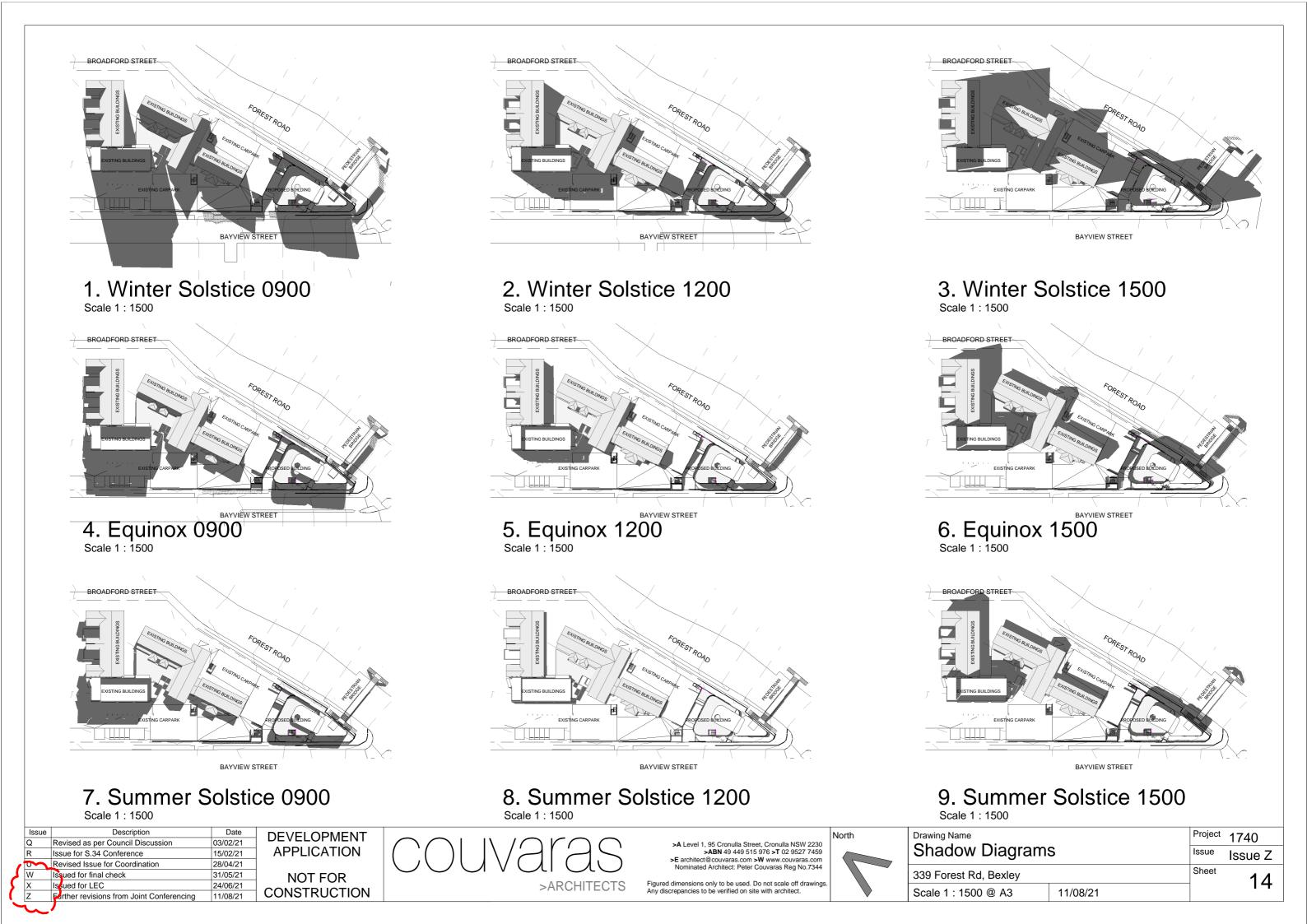
Include Silence Air Vents or similar vents in the walls for the purpose of inlet air having an insertion loss of not less than 21dB(A)] and similar performing vents in the ceiling to achieve natural cross ventilation

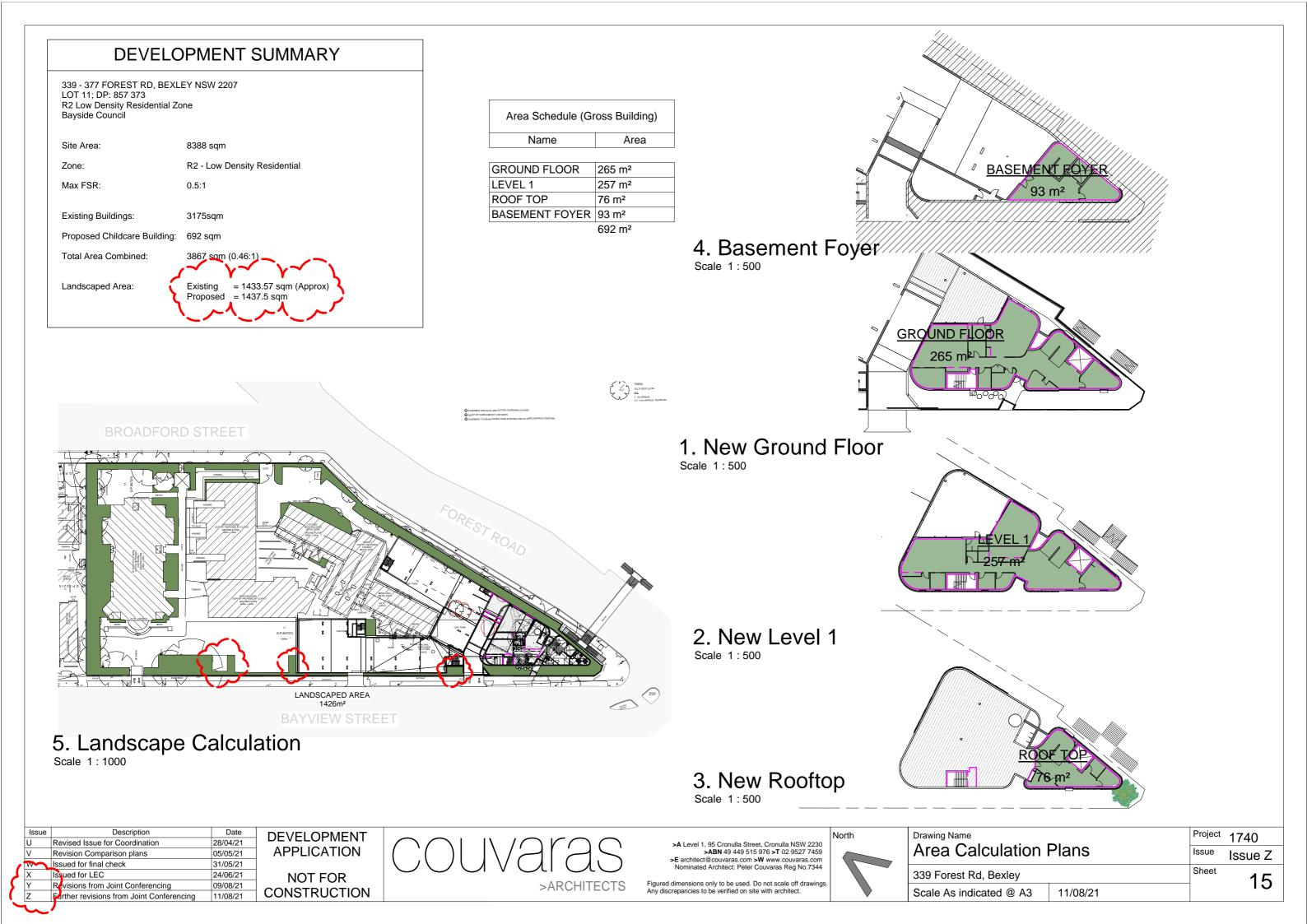
		Project	1740
		Issue	Issue Z
Bexley		Sheet	12
@ A3	11/08/21		12

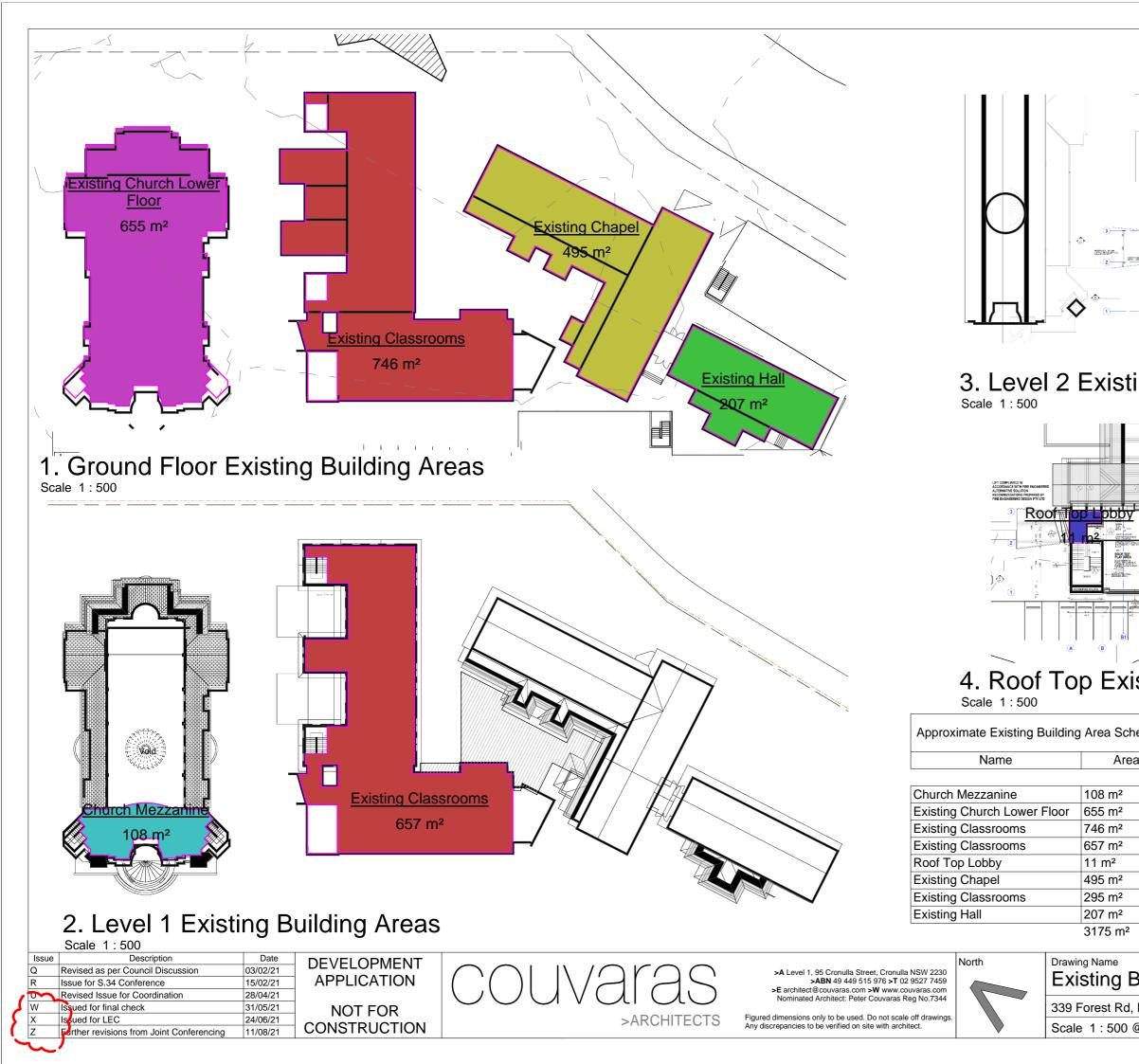


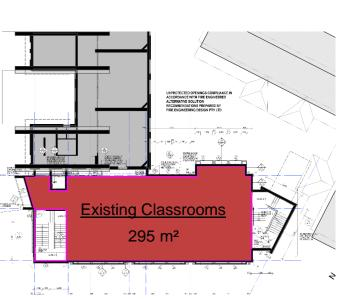


			1740
omparison		Issue	Issue Z
, Bexley		Sheet	13A
@ A3	11/08/21		137

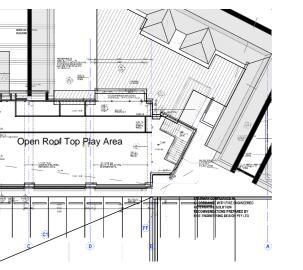








3. Level 2 Existing Building Areas

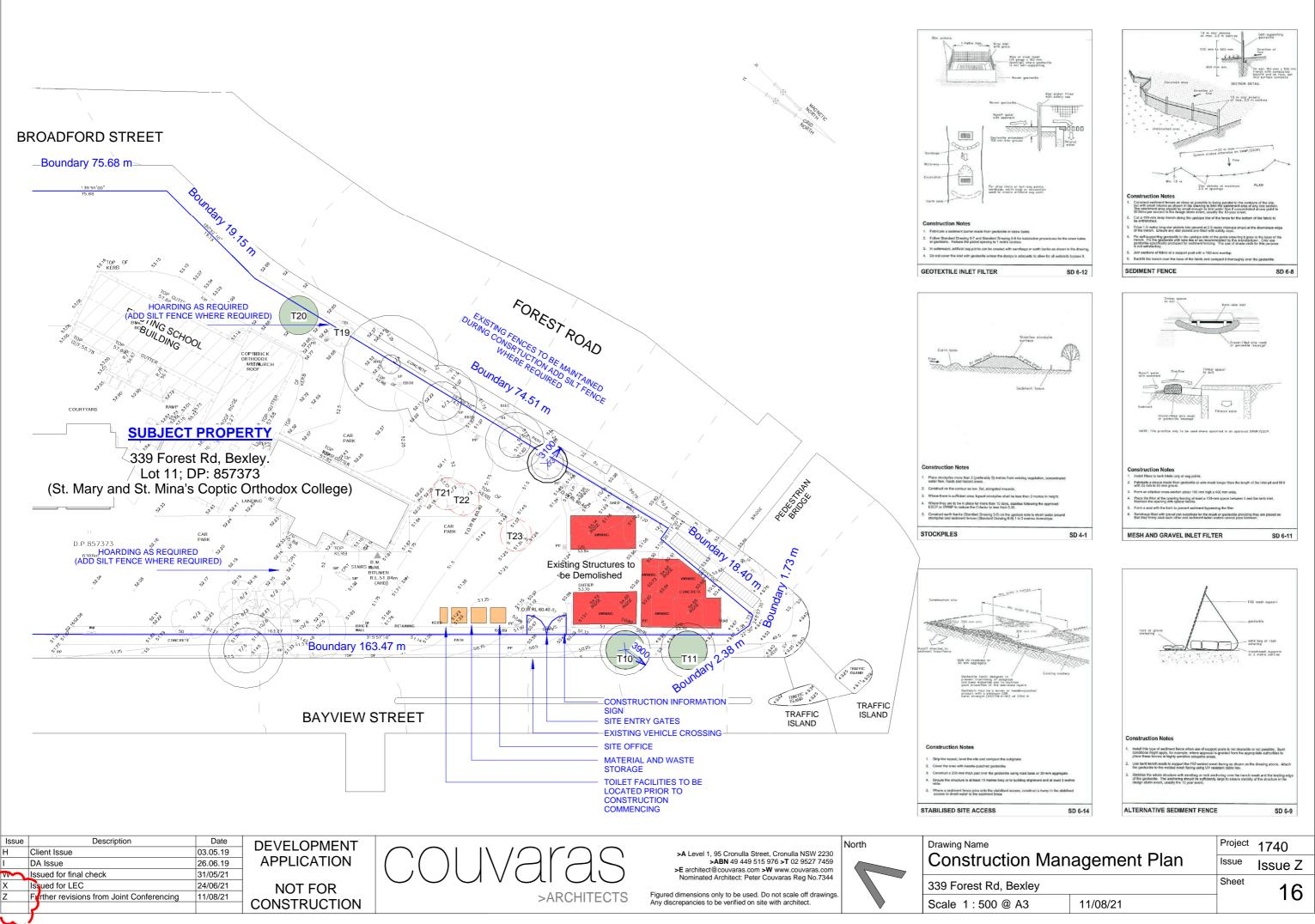


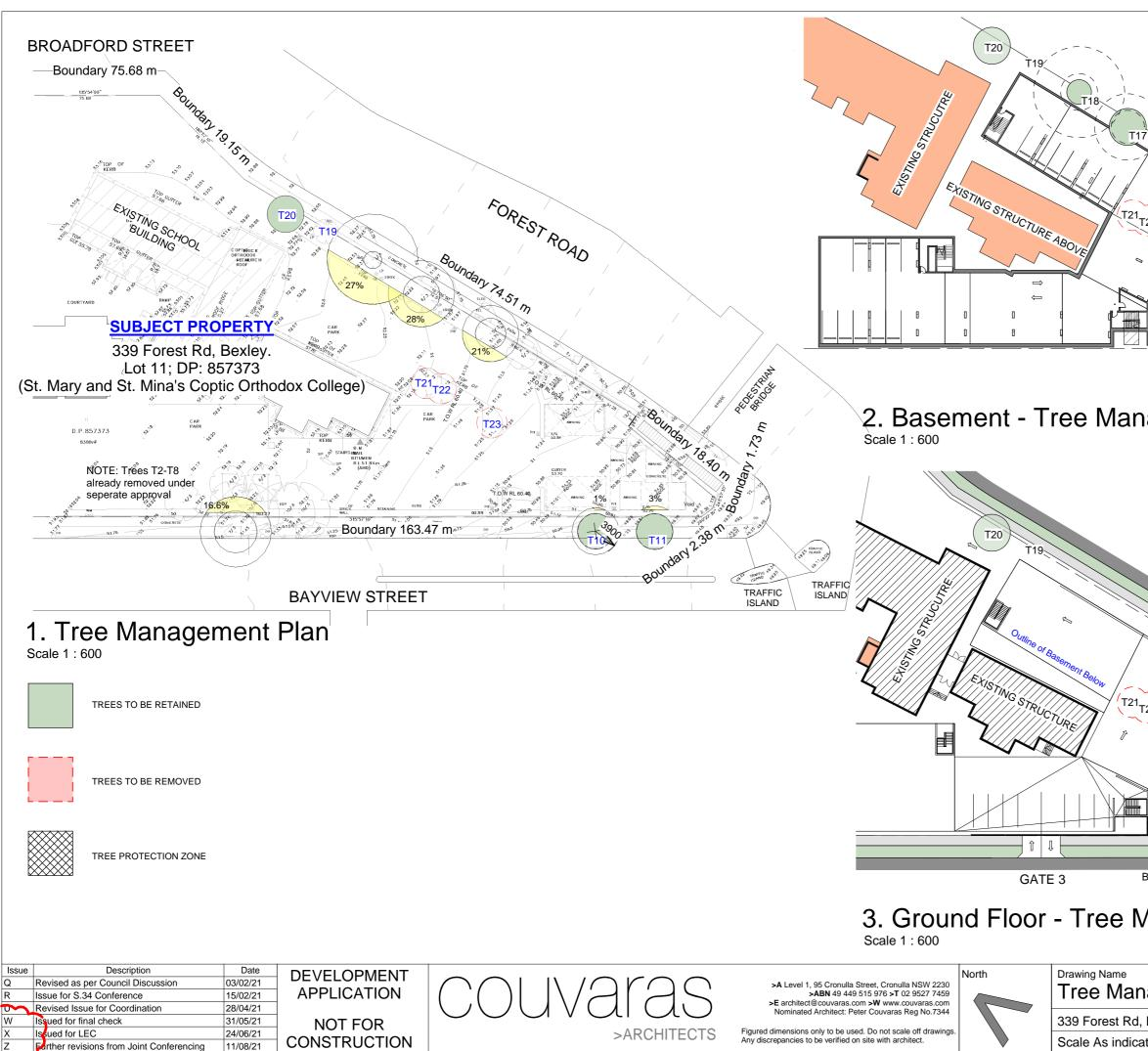
4. Roof Top Existing Building Area

nedule				
а	AREA SUN	AREA SUMMARY		
	Max FSR:	0.5:1 (4194n	n²)	
	Existing Buildings:	3175m ²		
	Proposed Childcare Building:	828m²		
	Total Area Combined:	4003m² (0.4	7:1)	
Project 174				1740
Buildir	ng Area Calcs		Issue	Issue Z
			Choot	

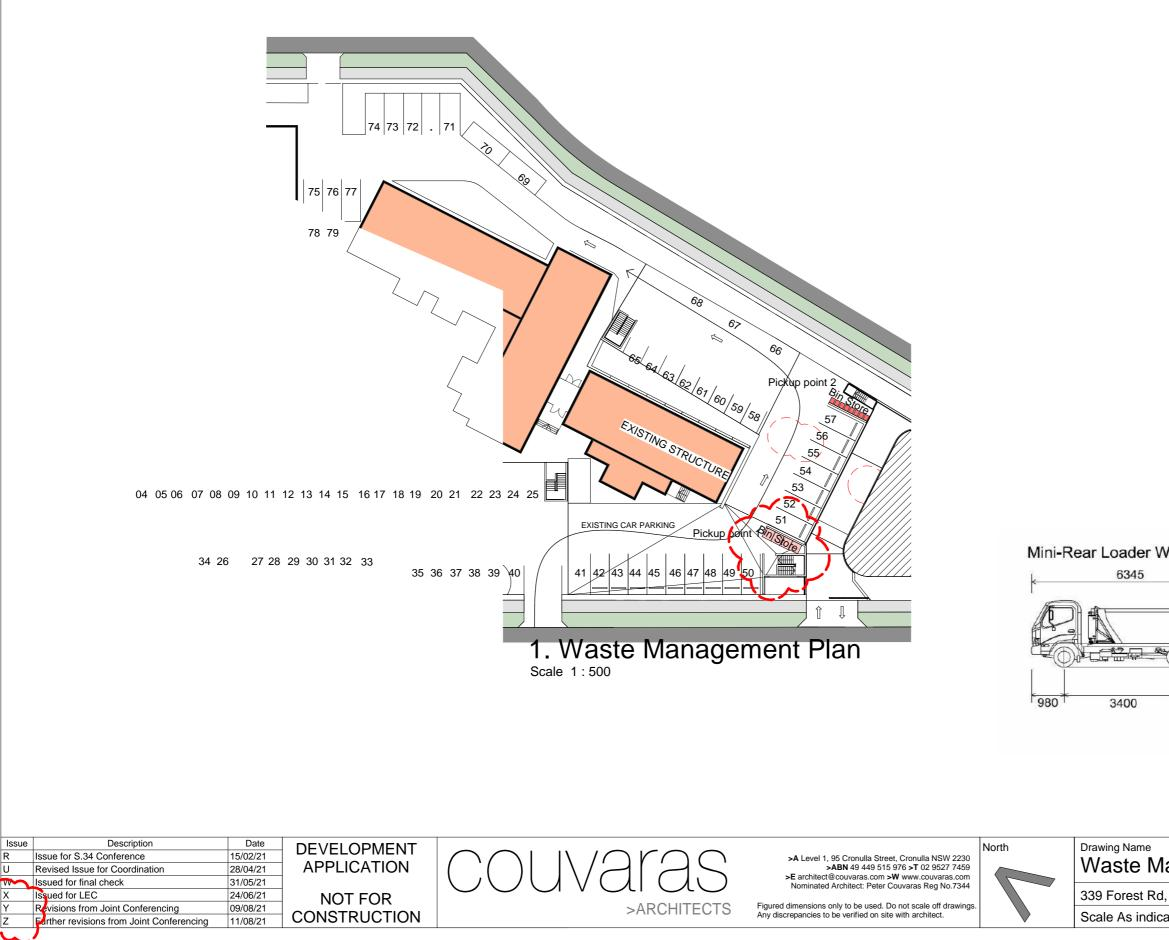
15A

0		
, Bexley		Sheet
@ A3	11/08/21	

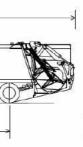




TID TID TID TID TID TID TID TID	
T2 T2 T2 T23 T23 T23 T10 T11	
BASEMENT ENTRY	
nagement Plan	Project 1740
, Bexley ated @ A3 11/08/21	Sheet 17



Mini-Rear Loader Waste Collection Vehicle



VEHICLE ENVELOPE (FORWARD)

300mm CLEARANCE (FORWARD)

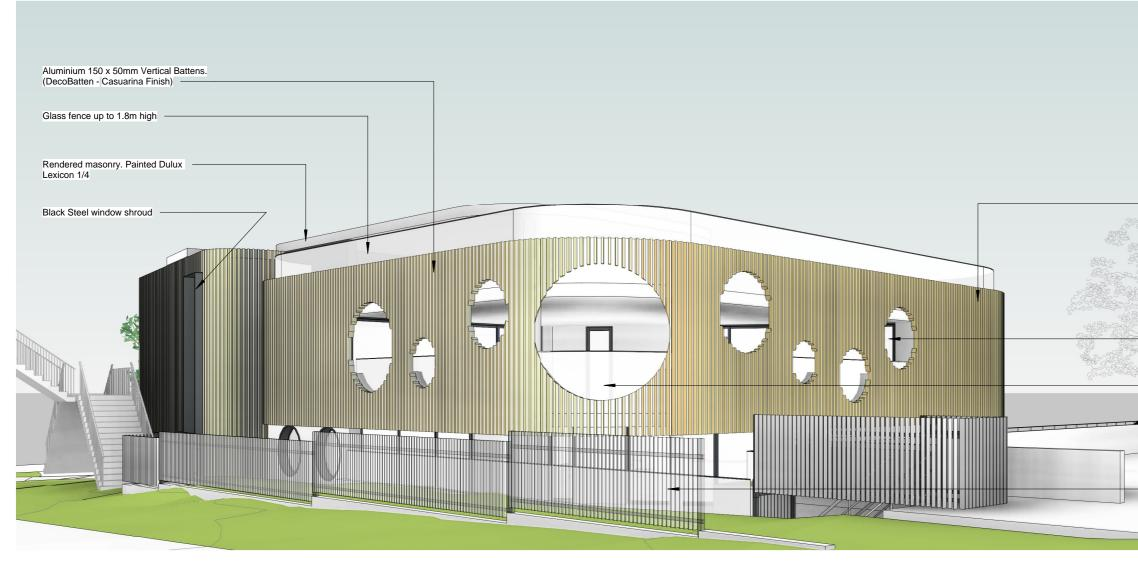
VEHICLE ENVELOPE (REVERSE)

300mm CLEARANCE (REVERSE)

Overall Length Body Width Overall Body Height Min Body Ground Clearance Track Width Lock to Lock Time Curb to Curb Turning Radius



		Project	1740
anagement Plan			Issue Z
, Bexley		Sheet	18
ated @ A3	11/08/21		10





	Issue	Description	Date	DEVELOPMENT		
	Q	Revised as per Council Discussion	03/02/21	-	$ \cap \cap \setminus \cap \cap \cap \cap $	>A Level 1, 95 Cronulla Street, Cronulla
	R	Issue for S.34 Conference	15/02/21	APPLICATION		>ABN 49 449 515 976 >T 02
/	U~	Revised Issue for Coordination	28/04/21			>E architect@couvaras.com >W www.co Nominated Architect: Peter Couvaras R
	W	Issued for final check	31/05/21	NOT FOR		
\$	Х	Isoued for LEC	24/06/21		>ARCHITECTS	Figured dimensions only to be used. Do not scale
(Z	Further revisions from Joint Conferencing	11/08/21	CONSTRUCTION		Any discrepancies to be verified on site with archi
	-			•	•	

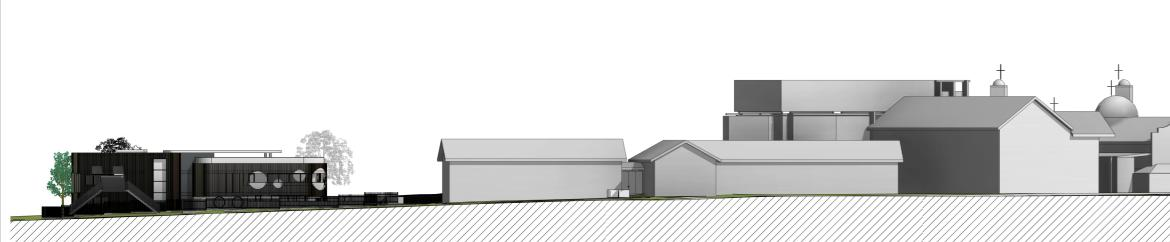
North a NSW 2230 2 9527 7459 ouvaras.com Reg No.7344

Drawing Name

Scale @ A3

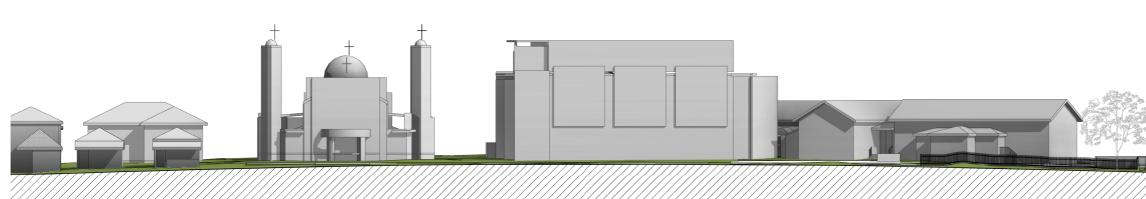
e off drawings itect.






1. North East Context

Scale 1:500



2. North West Context


Scale 1:500

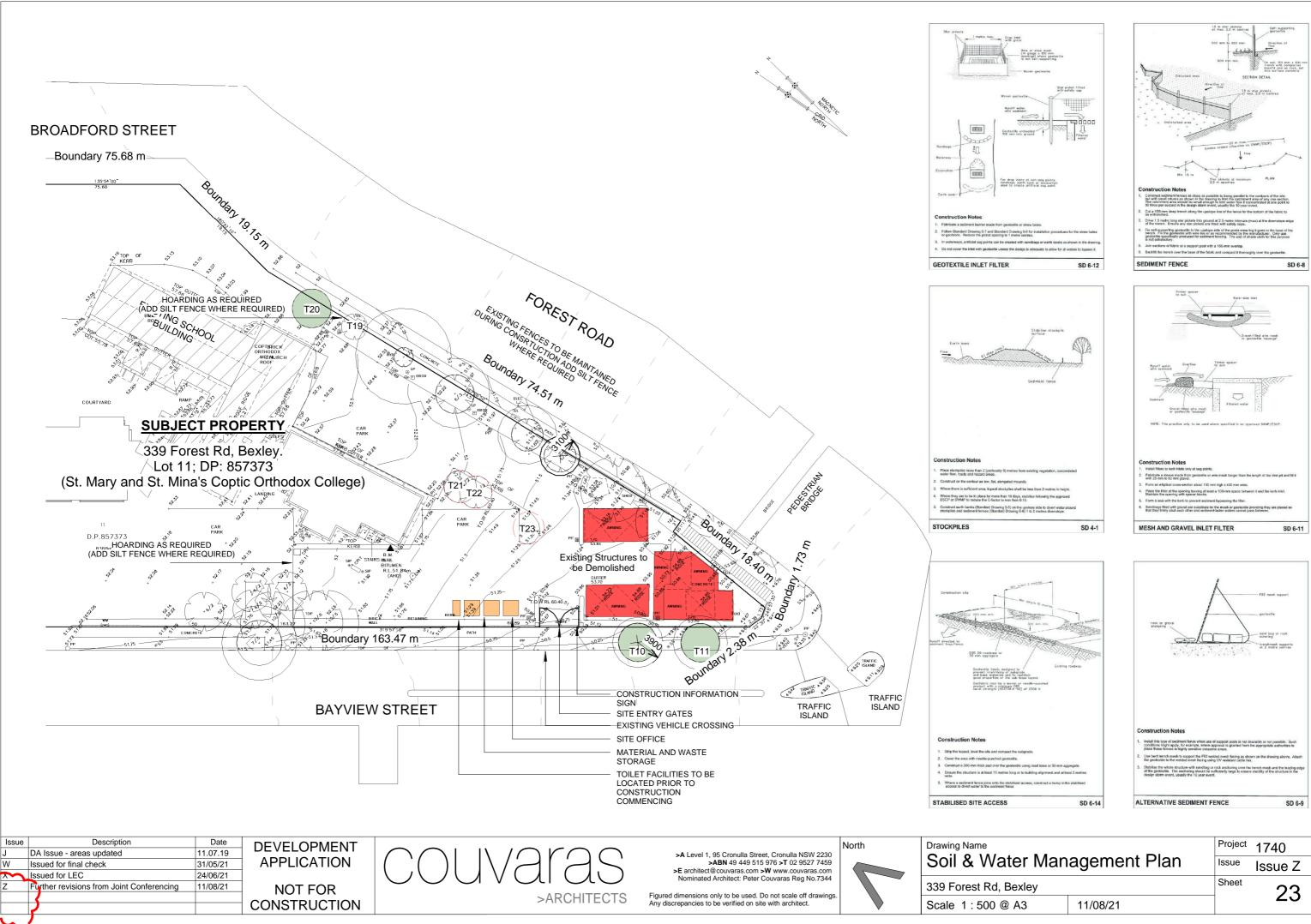


3. South Context

Scale 1:500







	Project	1740	
ater Man	Issue	Issue Z	
Bexley	Sheet	23	
@ A3	11/08/21		20





Gate from playground to bin store



>A Level 1, 95 Cronulla Street, Cronulla NSW 2230
>ABN 49 449 515 976 >T 02 9527 7459
>E architect@couvaras.com >W www.couvaras.com
Nominated Architect: Peter Couvaras Reg No.7344

Figured dimensions only to be used. Do not scale off drawings Any discrepancies to be verified on site with architect.



	Description	Date	DEVELOPMENT
Revised as per Council Discussion		03/02/21	•
Issue for S.34 Conference		15/02/21	APPLICATION
	Revised Issue for Coordination	28/04/21	
	Issued for final check	31/05/21	NOT FOR
	Isoued for LEC	24/06/21	
	Further revisions from Joint Conferencing	11/08/21	CONSTRUCTION

Issue

Q

R

W

02/21	
02/21	APPLICATION
04/21	
05/21	NOT FOR
06/21	
08/21	

APPLICATION	
NOT FOR	

APPLICATION	
NOT FOR	
CONSTRUCTION	

Bin Store			
(D		Project	1740
t Perspectives		Issue	Issue Z
Bexley	11/08/21	Sheet	25


S.





Playground above driveway

Bin Store



>A Level 1, 95 Cronulla Street, Cronulla NSW 2230
>ABN 49 449 515 976 >T 02 9527 7459
>E architect@couvaras.com >W www.couvaras.com
Nominated Architect: Peter Couvaras Reg No.7344



Description		Date	DEVELOPMENT
Revised as per Council Discussion		03/02/21	-
Issue for S.34 Conference		15/02/21	APPLICATION
	Revised Issue for Coordination	28/04/21	
	Issued for final check	31/05/21	NOT FOR
	Isoued for LEC	24/06/21	
	Further revisions from Joint Conferencing	11/08/21	CONSTRUCTION

Issue

Q

R

W

	03/02/21	
	15/02/21	APPLICATIO
	28/04/21	
	31/05/21	NOT FOR
	24/06/21	
1	11/08/21	CONSTRUCTI

APPLICATION
NOT FOR

APPLICATION	
NOT FOR	
ONSTRUCTION	

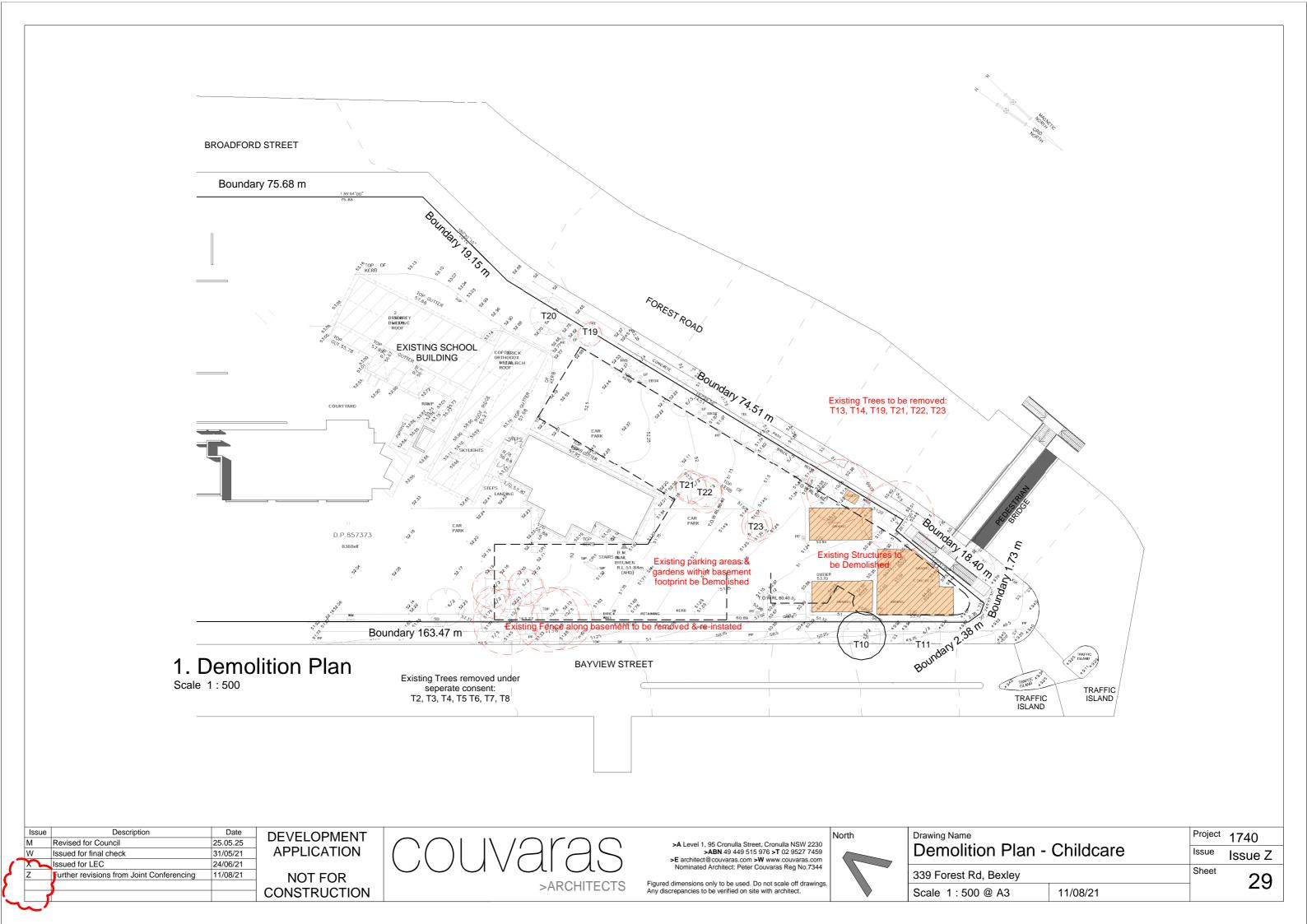


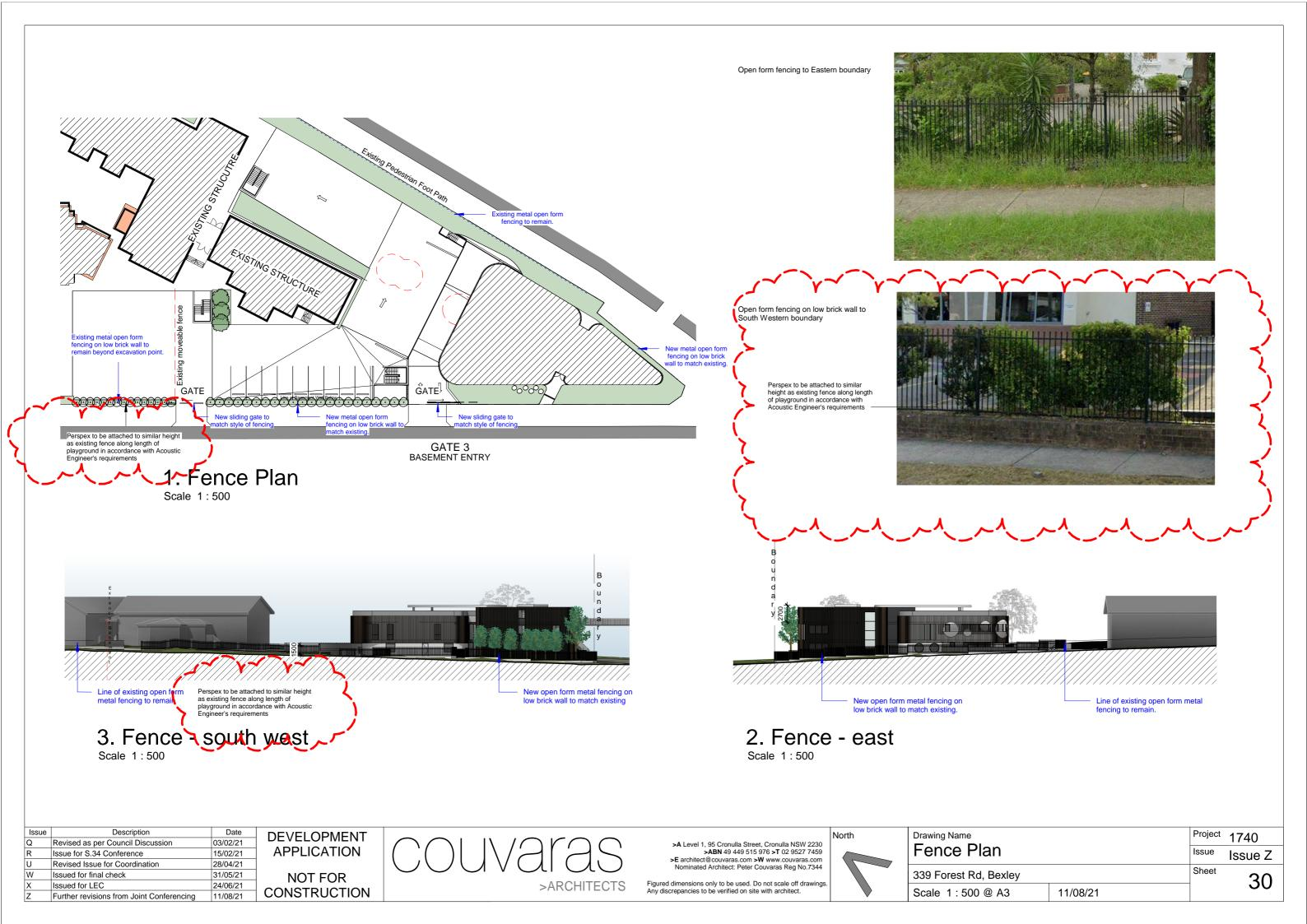
2	Figured dimensions only to be used. Do not scale
	Any discrepancies to be verified on site with archit

24/06/21 11/08/21

rther revisions from Joint Conferencing

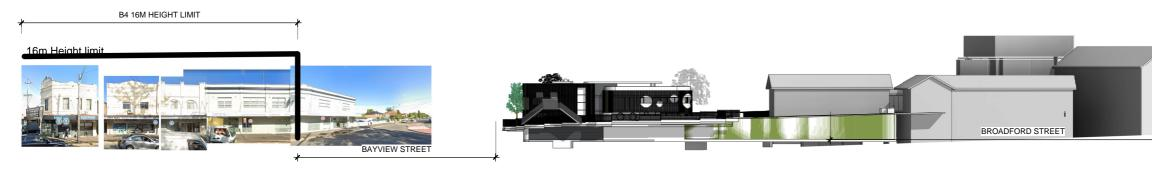
-	NUTFUR
-	CONSTRUCTION
_	







1. Forest Road Westerly Streetscape Scale 1:250



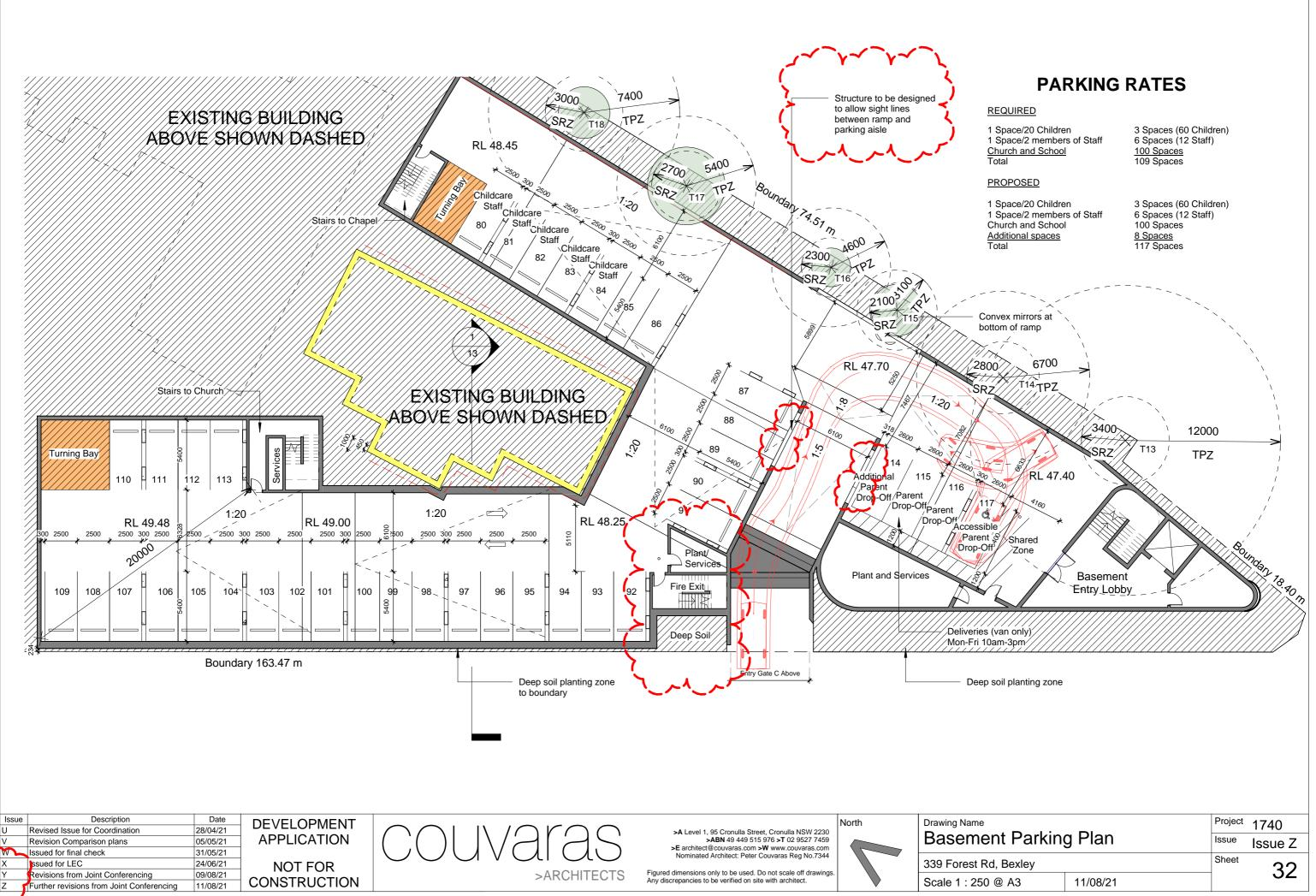
2. Forest Road Easterly Context

Scale 1 : 750

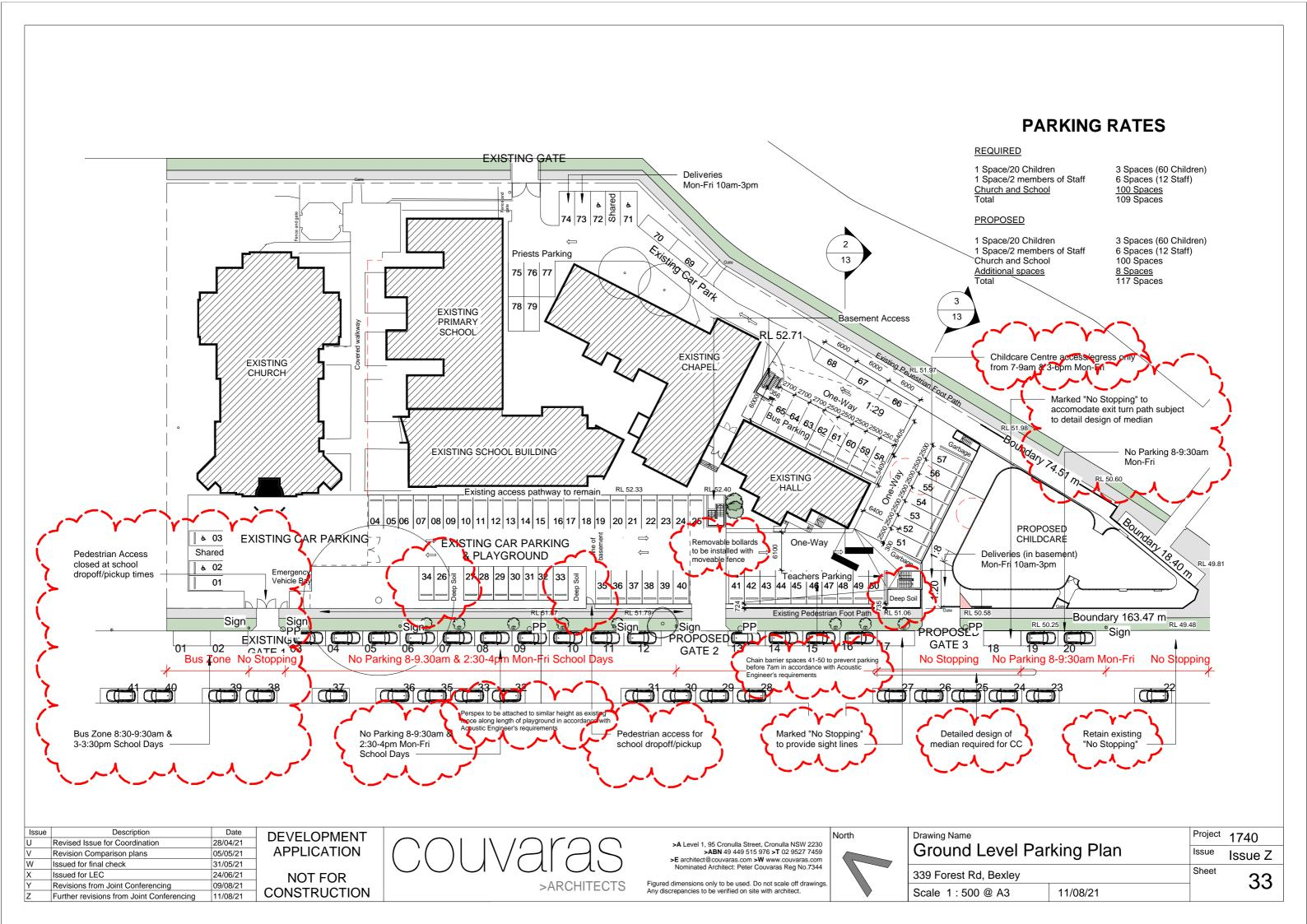


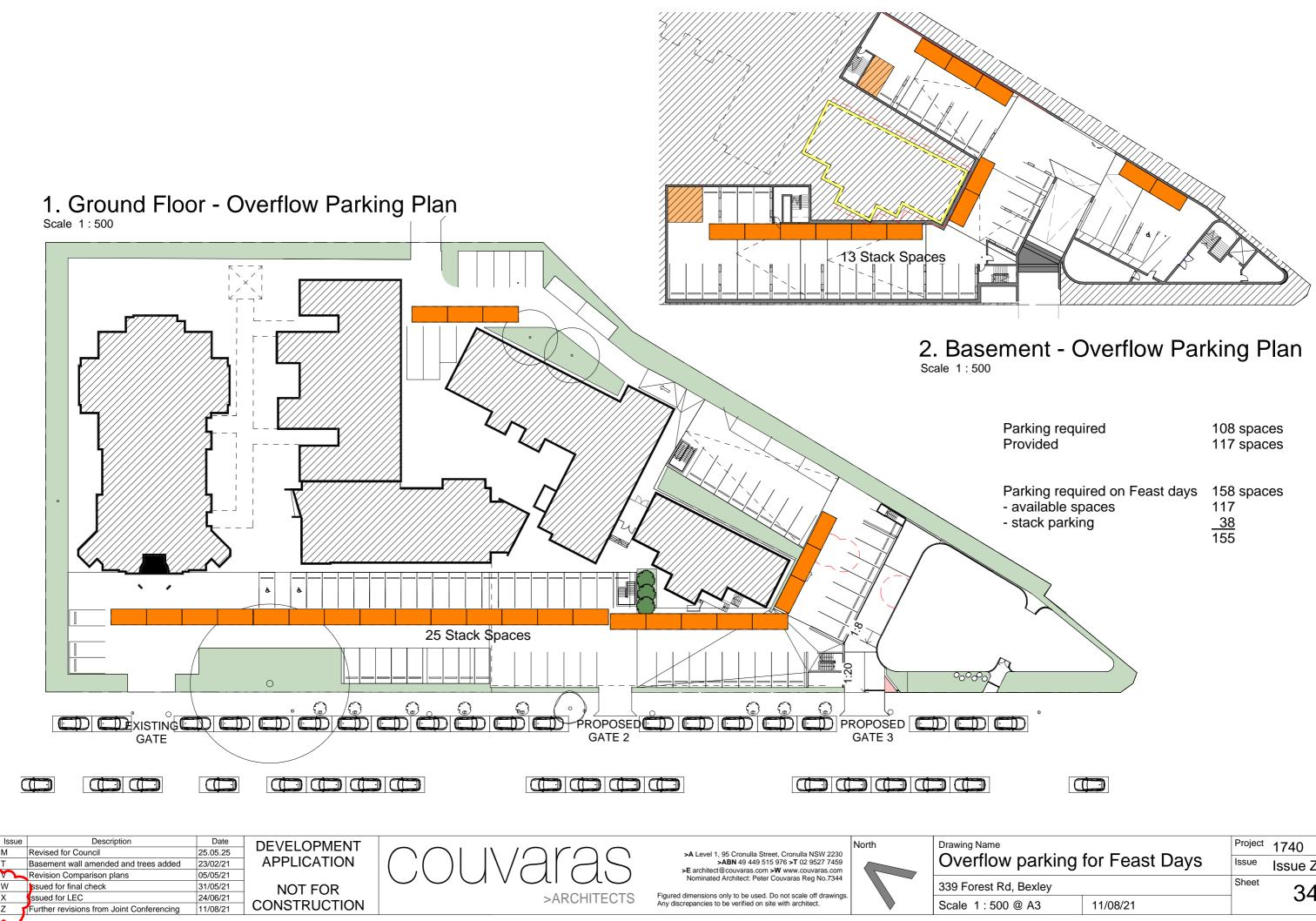


		Project	1740
аре		Issue	Issue Z
, Bexley		Sheet	31
ated @ A3	11/08/21		51



			oject	1740
nt Parking Plan			ue	Issue Z
, Bexley	Bexley Sheet 34		32	
@ A3	11/08/21			52





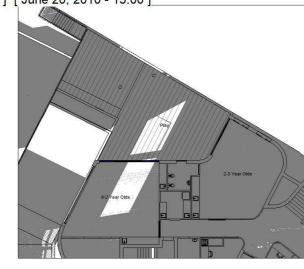
arking required	108 spaces
ovided	117 spaces

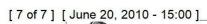
arking required on Feast days
vailable spaces
tack parking

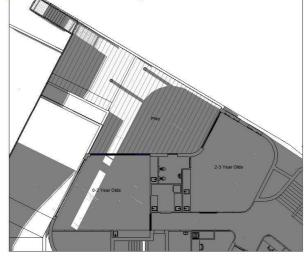
158	spaces
117	
38	
155	

parking for Feast Days			
	Sheet	34	
11/08/21		54	
		Sheet	

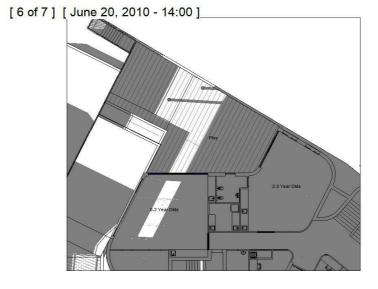
	Issue	Description	Date	DEVELOPMENT			North	Drawing Name
	Q	Revised as per Council Discussion	03/02/21	-	$\square \square $	>A Level 1, 95 Cronulla Street, Cronulla NSW 2230		, v
_	R	Issue for S.34 Conference	15/02/21	APPLICATION		>ABN 49 449 515 976 >T 02 9527 7459		Ground Fl
		Revised Issue for Coordination	28/04/21			>E architect@couvaras.com >W www.couvaras.com Nominated Architect: Peter Couvaras Reg No.7344		
	W	ssued for final check	31/05/21	NOT FOR		Č.		339 Forest Rd, E
	X	ssued for LEC	24/06/21		>ARCHITECTS	Figured dimensions only to be used. Do not scale off drawings. Any discrepancies to be verified on site with architect.		
	Z 🕇	Further revisions from Joint Conferencing	11/08/21	CONSTRUCTION		Any discrepancies to be verified on site with architect.		Scale @ A3







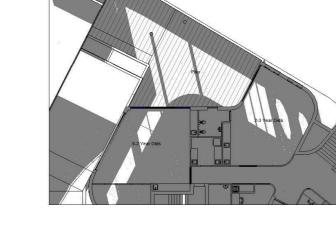
[5 of 7] [June 20, 2010 - 13:00]

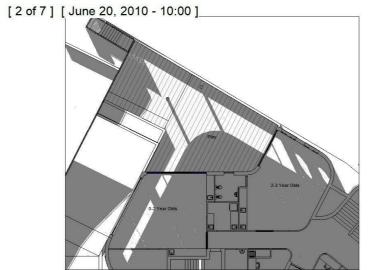


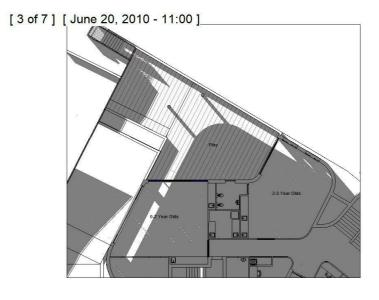
[4 of 7] [June 20, 2010 - 12:00]_

[1 of 7] [June 20, 2010 - 09:00]_





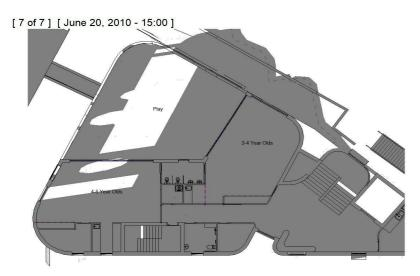


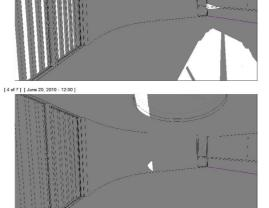


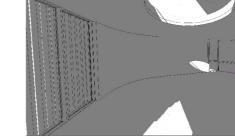
			1740
Floor Solar Access			Issue Z
Rd, Bexley			35
3	11/08/21		55

	Issue	Description	Date	DEVELOPMENT			North
	Q	Revised as per Council Discussion	03/02/21	-	$ \cap \cap \setminus / \cap r \cap \cap $	>A Level 1, 95 Cronulla Street, Cronulla NSW 2230	
	R	Issue for S.34 Conference	15/02/21	APPLICATION		>ABN 49 449 515 976 >T 02 9527 7459	
1		Revised Issue for Coordination	28/04/21]		>E architect@couvaras.com >W www.couvaras.com Nominated Architect: Peter Couvaras Reg No.7344	
~	W	ssued for final check	31/05/21	NOT FOR		с С	
>	Х	ssued for LEC	24/06/21		>ARCHITECTS	Figured dimensions only to be used. Do not scale off drawings. Any discrepancies to be verified on site with architect.	
	Z 🚺	Further revisions from Joint Conferencing	11/08/21	CONSTRUCTION		Any discrepancies to be verified on site with architect.	

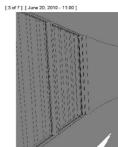
[1 of 7] [June 20, 2010 - 09:00]

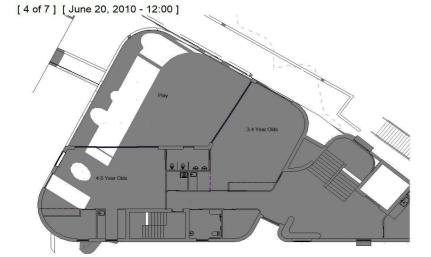


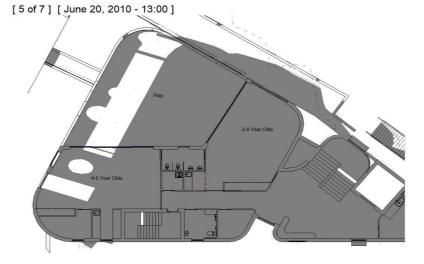


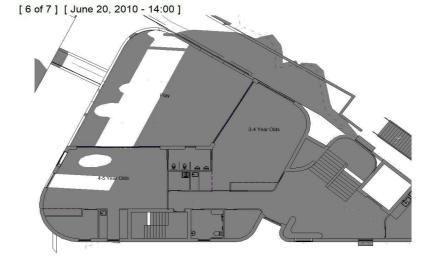


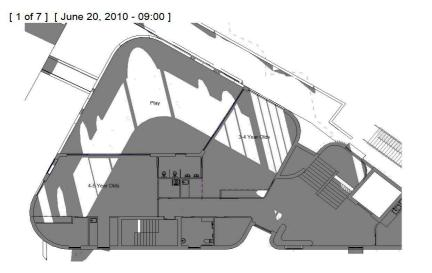
[2 of 7] [June 20, 2010 - 10:00]

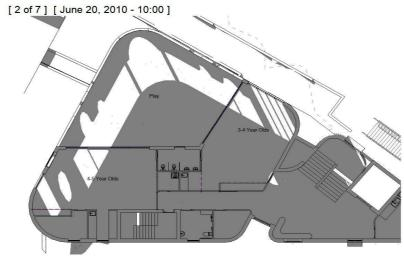


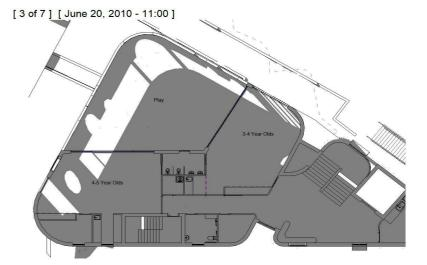


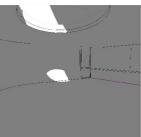




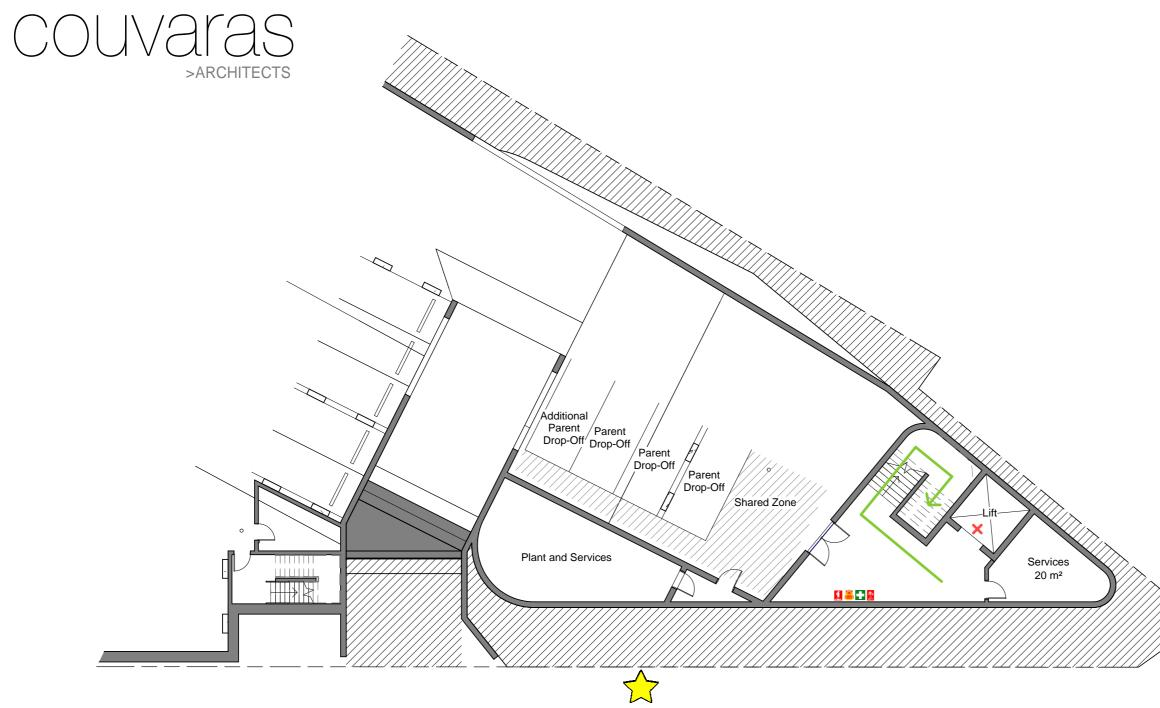








Drawing Name Level 1 Solar Access		Project	1740
		Issue	Issue Z
339 Forest Rd, Bexley		Sheet	36
Scale @ A3	11/08/21		50



Bayview Street

Legend		
Primary Assembly Point	\checkmark	
Primary Point Pathway	—	
Fire Extinguisher		
First Aid Kit	-	
Emergency Bag		
Emergency Blanket	REE BLANGT	

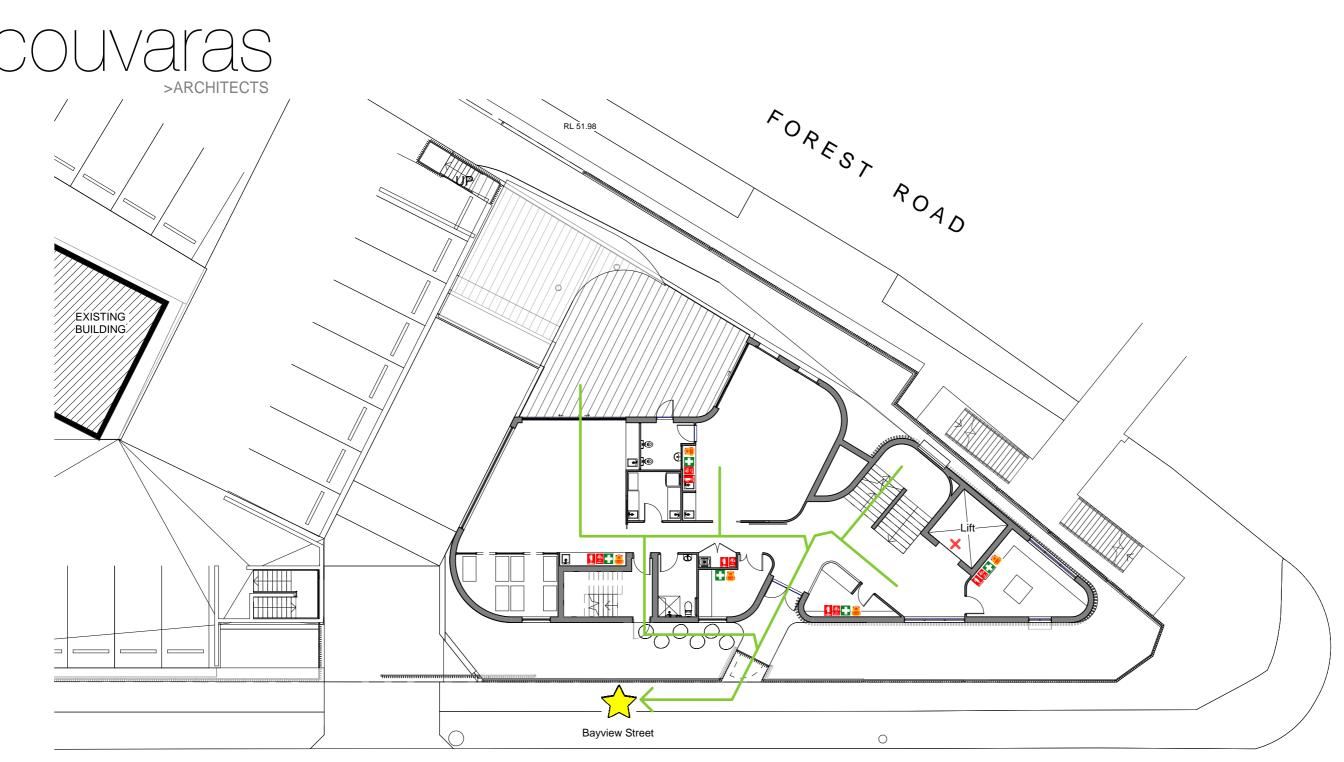
1740

339 Forest Rd, Bexley





Schematic plans only. NOT FOR CONSTRUCTION



Legend		
Primary Assembly Point	\bigtriangleup	
Primary Point Pathway		
Fire Extinguisher	IN HE HE HE	
First Aid Kit	-	
Emergency Bag		
Emergency Blanket	Alex Inter	

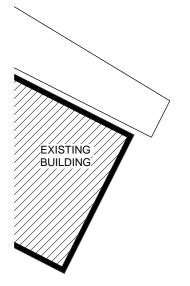
BAYVIEW STREET

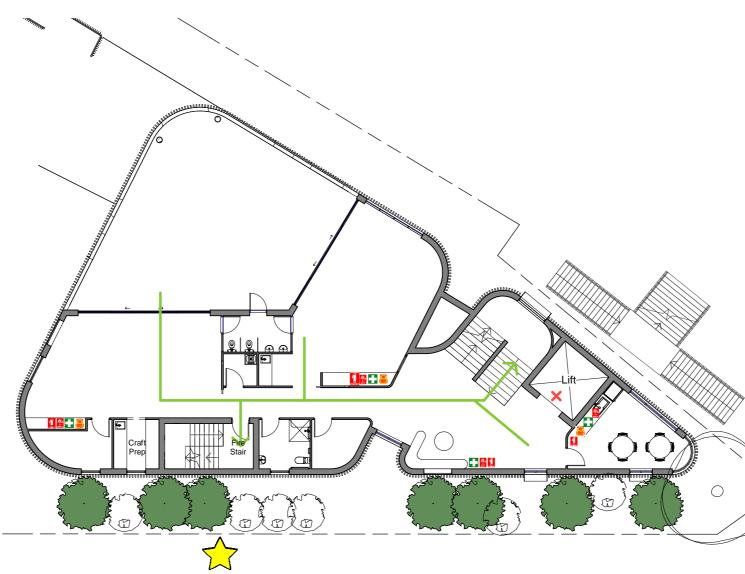
1740



Schematic plans only. NOT FOR CONSTRUCTION







Bayview Street

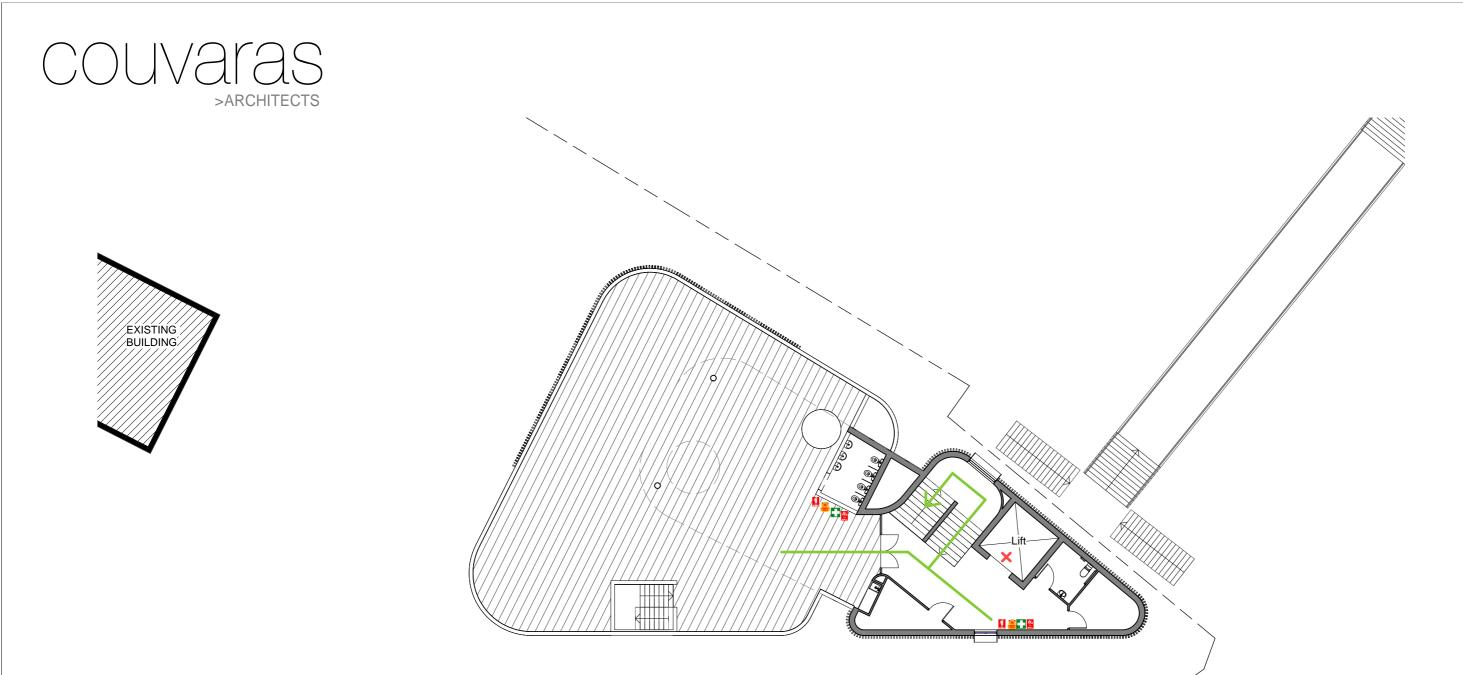
Legend		
Primary Assembly Point	\bigtriangleup	
Primary Point Pathway	—	
Fire Extinguisher		
First Aid Kit	-	
Emergency Bag	<u></u>	
Emergency Blanket	ATA FRE ILLINGT	

1740





Schematic plans only. NOT FOR CONSTRUCTION





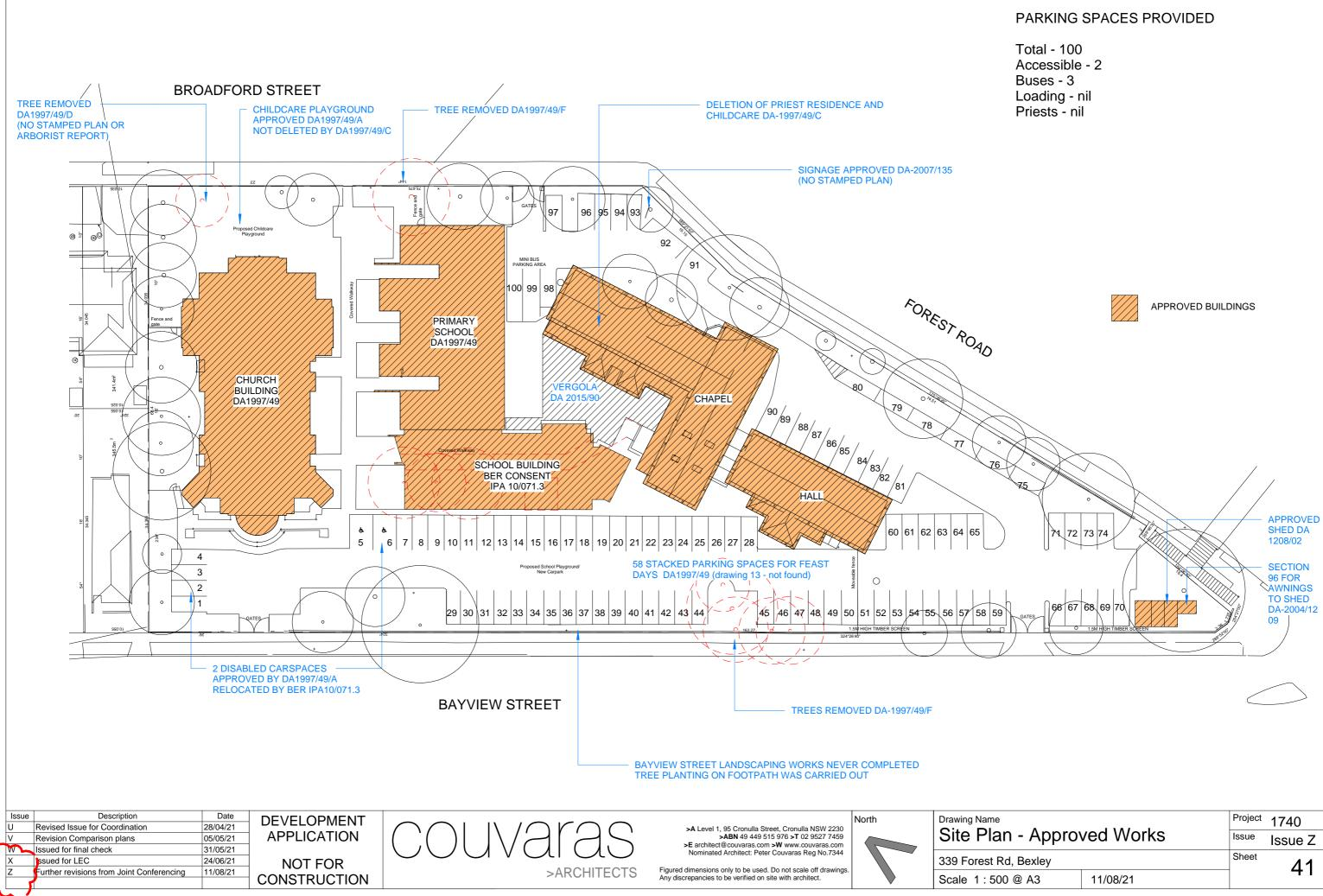
Legend		
Primary Assembly Point	\bigtriangleup	
Primary Point Pathway		
Fire Extinguisher	IN ETHADES	
First Aid Kit	-	
Emergency Bag		
Emergency Blanket	ANA REFE	

Issued for final check 31/05/21 W Issued for LEC 24/06/21 11/08/21 Further revisions from Joint Conferencing

1740

339 Forest Rd, Bexley







- Approved Works		Project	1740
		Issue	Issue Z
Bexley		Sheet	41
@ A3	11/08/21		-+ 1

